

Citation: O'Shea JM, Lemke AK, Nash BS, Sonnenburg EP, Ferguson JR, Nyers AJ, et al. (2021) Central Oregon obsidian from a submerged early Holocene archaeological site beneath Lake Huron. PLoS ONE 16(5): e0250840. https://doi. org/10.1371/journal.pone.0250840

Editor: Michael D. Petraglia, Max Planck Institute for the Science of Human History, GERMANY

Received: January 29, 2021

Accepted: April 15, 2021

Published: May 19, 2021

Copyright: © 2021 O'Shea et al. This is an open access article distributed under the terms of the Creative Commons Attribution License, which permits unrestricted use, distribution, and reproduction in any medium, provided the original author and source are credited.

Data Availability Statement: All relevant data are within the manuscript and its <u>Supporting</u> Information files. The artifacts are housed in the Museum of Anthropological Archaeology, University of Michigan on Ioan from the State of Michigan.

Funding: The work described in this report has been funded in part by National Science Foundation awards number BCS 0829324, 0964424, 1441241, 1530628, and by NOAA Ocean Exploration award NA100AR0110187, obtained by JO. Beyond the RESEARCH ARTICLE

Central Oregon obsidian from a submerged early Holocene archaeological site beneath Lake Huron

John M. O'Shea¹*, Ashley K. Lemke², Brendan S. Nash¹, Elisabeth P. Sonnenburg³, Jeffery R. Ferguson⁴, Alex J. Nyers⁵, Danielle J. Riebe⁶

Museum of Anthropological Archaeology, University of Michigan, Ann Arbor, MI, United States of America,
Department of Sociology and Anthropology, University of Texas at Arlington, Arlington, TX, United States of America,
Lake Superior National Marine Conservation Area, Parks Canada, Canada,
University of Missouri Research Reactor Center (MURR), Columbia MO, United States of America,
Northwest Research Obsidian Studies Laboratory, Corvallis, OR, United States of America,
Department of Anthropology, University of Georgia, Athens, GA, United States of America

* joshea@umich.edu

Abstract

Obsidian, originating from the Rocky Mountains and the West, was an exotic exchange commodity in Eastern North America that was often deposited in elaborate caches and burials associated with Middle Woodland era Hopewell and later complexes. In earlier times, obsidian is found only rarely. In this paper we report two obsidian flakes recovered from a now submerged paleolandscape beneath Lake Huron that are conclusively attributed to the Wagontire obsidian source in central Oregon; a distance of more than 4,000 km. These specimens, dating to ~ 9,000 BP, represent the earliest and most distant reported occurrence of obsidian in eastern North America.

Introduction

Obsidian, or volcanic glass, is a prized raw material for knappers, both ancient and modern, with its lustrous appearance, predictable flaking, and resulting razor-sharp edges. As such, it was used and traded widely throughout much of human history. Since obsidian has unique, identifiable chemical signatures, it has also played an important role in the documentation and analysis of ancient exchange networks in places as diverse as the Arctic, the Eastern Mediterranean, Southeast Asia, and Mexico [1-6].

Within the continental United States and Canadian provinces, the principle sources of obsidian are found in the Pacific Northwest, as far east as South Dakota; and in the Southwest, particularly in Arizona and New Mexico [7–9]. While the use of obsidian is ubiquitous in the West, the pattern of archaeological occurrences East of the Rocky Mountains follows a distinct chronological pattern with obsidian appearing late as an important exotic good in the Middle Woodland Hopewell complex but only very sporadically before this [10,11]. Earlier occurrences are scattered across the Plains and further East but tend to be represented by very small numbers of flakes found within Late Archaic and Early Woodland contexts [12–16].

proposal review process, the funders had no role in study design, data collection and analysis, decision to publish or preparation of the manuscript.

Competing interests: The authors have declared that no competing interests exist.

Additionally, most of this obsidian derives from the eastern most sources in Wyoming and New Mexico, along with a small amount from Idaho. Obsidian from the far western United States is rarely found in the East.

Given this established pattern of spatial and chronological distribution, the discovery of two obsidian flakes attributable to ~ 9000 yrs BP from the bottom of Lake Huron is unprecedented. The fact that both specimens are unambiguously derived from the Wagontire source in central Oregon, a distance of ~4,000 km, is extraordinary. These specimens represent the oldest and farthest east confirmed occurrence of western obsidian in the continental United States. In this report we document the context of the find, describe the specimens, and present the detailed compositional data that allows the specimens to be linked to their central Oregon source.

Materials and methods

Over the past 18,000 years water levels in the North American Great Lakes have fluctuated significantly. These dynamic water levels, coupled with isostatic rebound since the last ice age, exposed and then submerged vast areas of land [17]. At the lowest water level, these areas were inhabited by plants, animals, and humans [18,19]–a now submerged paleolandscape which holds evidence of a past occupation. During the Lake Stanley low water stage, between 10,000 and 8,000 BP [20,21], the Alpena-Amberley Ridge (AAR) landform represented a dry land corridor that linked northeastern Lower Michigan with southern Ontario (Fig 1). With the rise in water levels at the end of Lake Stanley, the landform was inundated and never again exposed. As such it provides a unique record of final Pleistocene and Early Holocene environments and cultural adaptations in the Great Lakes region. Archaeological research on this landform has documented constructed features including stone drive lines, hunting blinds, and fire rings [22,23]. Excavations at archaeological sites on the AAR have produced lithic debris and debitage [19].

The obsidian artifacts were recovered from sample DA-1 comprised of 3 litres of sediment that was hand excavated at a depth of 105' ft (32 m) in an area between two identified hunting structures, TV-1 and V-Cluster [22]. Radiocarbon determinations associated with this depth/ elevation date the occupation between 9000 and 8800 cal yr BP [19,21] (S1 Table). Paleoenvironmental indicators, specifically testate amoebae and air breathing snails, indicate that the immediate area was a swamp/bog with scattered trees in a location generally characterized as subarctic [24].

Two small flakes were recovered from sample DA-1 (Table 1, Figs 2 and 3). Both are curated in the Great Lakes Range of the Museum of Anthropological Archaeology at the University of Michigan. The larger specimen (laboratory number 105–1) is a mostly complete, roughly triangular, biface thinning flake made from a black and translucent material with a sub-vitreous texture. The flake has clear ventral and dorsal faces with evidence of flake scars from an earlier stage of reduction on the latter. One lateral edge leading to a crushed platform is feathered in termination, while the other is step fractured, possibly from two or three failed percussion flake removal strikes, or perhaps from use. Opposite of the platform, the third edge terminates in an irregular fashion. Half of the edge plunges in a way to create a rolled termination that would have left a hinge or step on the biface, while the other half of this edge feathers out over top of the plunge in a way unique to obsidian.

The second specimen (laboratory number 105–2) is a small, very thin, translucent flake on a material visually similar to the larger specimen. The morphology is consistent with light percussion flaking on a biface. The flake has a ventral and dorsal face, but no platform. It is likely that this flake detached along with another flake during bifacial refurbishment.

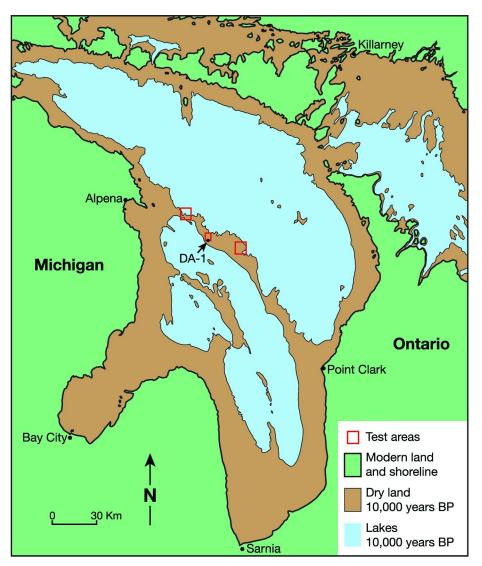


Fig 1. Map of the Lake Huron Basin. Areas shaded green represent the modern coast and land surface; brown areas represent dry land during the Lake Stanley lowstand, and blue represents the location of the lakes at approximately 10,000 yrs BP. Red rectangles represent areas where archaeological research has been conducted. The location of the obsidian finds, sample DA-1, is indicated.

https://doi.org/10.1371/journal.pone.0250840.g001

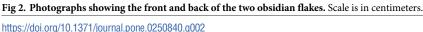
The small size and technological character of the obsidian flakes suggest they represent a fairly delicate biface refurbishment episode. The flakes do not display obvious evidence of use as tools themselves. Given their spatial association, raw material, and technological character, it is likely that these two flakes are from the same bifacial tool and were produced as a byproduct of a single resharpening event.

Table 1. Sample DA-1 specimen metrics.

Specimen	Length (mm)	Width (mm)	Thickness (mm)	Weight (g)
105-1	7.3	6.5	1.6	0.07
105-2	2.3	2.9	0.4	0.01

https://doi.org/10.1371/journal.pone.0250840.t001





Lithic materials recovered from the Lake Huron archaeological sites are typically fashioned on chert cobbles collected from local glacial deposits [19]. The two specimens from DA-1 stood out as unique given their qualitative characteristics and were identified as likely obsidian. To test this, the specimens were sent to the *Field Museum* and analyzed using a Bruker TRACER III-SD portable XRF apparatus, and the identification of obsidian was confirmed. The North American geological database at the *Field Museum* was not robust enough to identify the obsidian source for the specimens so the samples were transferred to the *Northwest Research Obsidian Studies Laboratory*. There the samples were analyzed with another XFR, confirmed again as obsidian with a likely source area of Central Oregon.

Given the remarkable distance between the find spot and the apparent source as well as the limitations of XRF analysis, the samples were further analyzed with a complementary method, neutron activation analysis (NAA). As the Lake Huron samples were small and potentially unique, the excavators were unwilling to undertake destructive analysis. As such the samples were transferred to the *University of Missouri Research Reactor center (MURR)* where analysis was conducted using only short irradiation NAA. This method allowed comparison with the laboratory's global database of sources and focused on an additional set of elements not accessible to XRF. More specific information on the materials and methods of underwater sample recovery and processing as well as NAA procedures can be found in <u>S1 Text</u>.

Results

The results of analysis using energy dispersive x-ray fluorescence (EDXRF) at the *Northwest Research Obsidian Studies Laboratory* are presented in Table 2A. The diagnostic trace element values used to characterize the samples were compared to those for known obsidian and finegrained volcanic sources reported in the literature and with unpublished trace element data collected through analysis of geological source samples [25]. Based on these comparisons, the two Lake Huron specimens were traced to source areas in central Oregon; nearly 4,000 km away (Fig 4). Three source areas in Central Oregon (Wagontire, Big Obsidian Flow, and Buried Obsidian Flow) were very similar in all of the elements typically analyzed by XRF but the most obvious difference was barium. Barium is somewhat difficult to measure by XRF, especially in smaller artifacts, therefore NAA analysis was used to differentiate between the central Oregon sources. Table 2B presents the results of the Short NAA run. The barium in the Obsidian Flow sources is about 900 ppm, but it is 1500 ppm in Wagontire. The two Lake Huron artifacts are both right at the expected 1500 ppm for Wagontire. There are similar differences for sodium with a similar match for Wagontire (Fig 5). The NAA data reveal that the two Lake Huron flakes are a clear match with the Wagontire source.

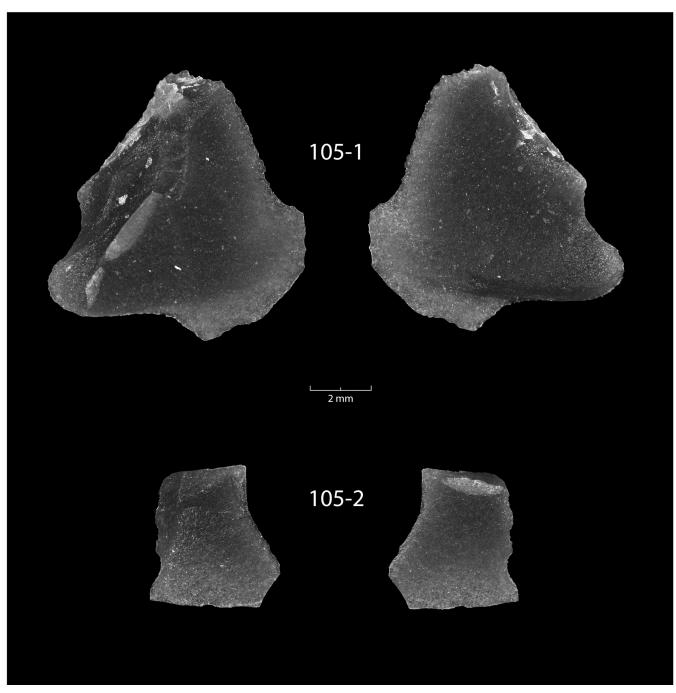


Fig 3. Photomicrographs of the two obsidian flakes on a dark field to highlight flake modification. Scale is in millimeters.

https://doi.org/10.1371/journal.pone.0250840.g003

The NAA results were compared to the entire database of sources at MURR, including almost every known source worldwide. The only possible match was Wagontire. As such, the identification of both artifacts as obsidian was independently confirmed by three laboratories and two methods, while the specific sourcing of the artifacts to Central Oregon was confirmed by laboratories using both high definition XRF and NAA, and the specific source, Wagontire, was determined by NAA and comprehensive comparison to global obsidian sources.

ED-XRF Data (ppm)	RB	SR	Y	Zr	Nb	Ba
Wagontire Mean Values (n = 61)	107	43	55	330	21	1441
Wagontire Standard Deviations (n = 61)	4	2	2	3	2	70
Specimen 105–1	115	48	52	360	25	942
Specimen 105–2	102	46	46	297	19	NM
NAA Short Irradiation Data (ppm)	Na	Al	K	Mn	Ba	Dy
Wagontire Mean Values (n = 6)	33286	71001	35924	480.2	1425	9.12
Wagontire Standard Deviations (n = 6)	644	2436	1214	3.2	27	0.29
Specimen 105–1	35230	72735	35515	497.4	1545.1	8.91
Specimen 105–2	35522	36622	36622	510.0	1508.2	9.13

Table 2. Elemental concentrations for ED-XRF and short-irradiation NAA of Wagontire source samples and artifacts. a. Results of XRF Analysis. b. Results of Short Run NAA Analysis.

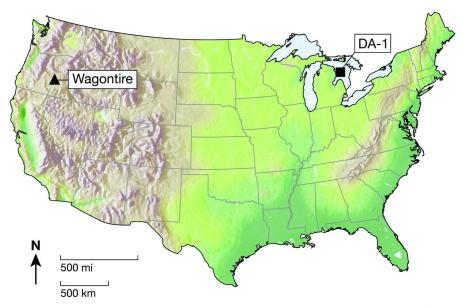
All trace element values reported in parts per million.

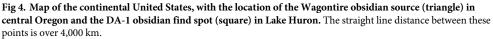
NM = Not measured.

https://doi.org/10.1371/journal.pone.0250840.t002

Discussion

The Lake Huron finds represent both the earliest and most easterly occurrence of western obsidian in the continental United States that have been recovered from a secure archaeological context. It is worth noting in this regard that this is the first documented archaeological context for Wagontire obsidian outside the state of Oregon. It is likely these artifacts were deposited as the result of a single event of biface refurbishment, suggesting a high level of curation. Yet, while clearly exotic, it is noteworthy that they are attributable to a relatively routine activity in a kill area and do not occur as part of any special or ritual context. The extreme distance between source and find location raises renewed questions concerning the scale of mobility and social connectedness during the Pleistocene-Holocene transition.





https://doi.org/10.1371/journal.pone.0250840.g004

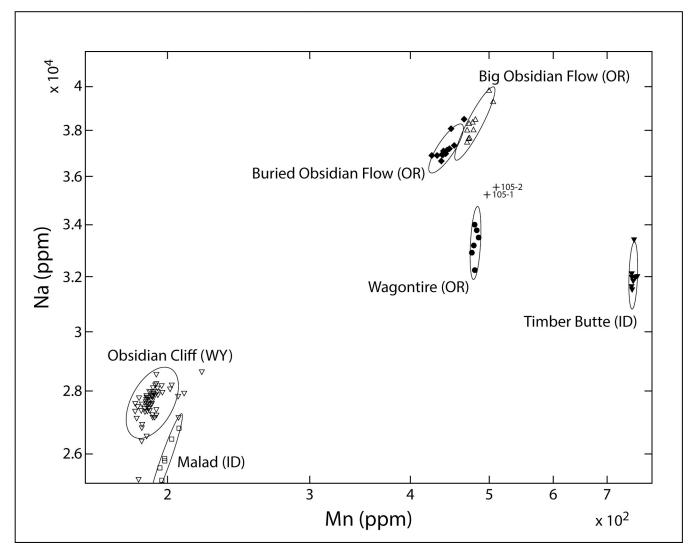


Fig 5. Displays measurement for two elements, sodium and manganese for several commonly utilized obsidian sources as well as the two Lake Huron artifacts. Ellipses represent statistical confidence intervals for geological source materials. It is clear that the Lake Huron artifacts most closely match the geological signature generated for the Wagontire source.

https://doi.org/10.1371/journal.pone.0250840.g005

While it is notoriously difficult to parse out the specific means for the long-distance movement of goods among mobile foraging populations (e.g. direct procurement, embedded procurement, down the line exchange, etc.), it seems probable that these specimens arrived in the Great Lakes through multiple hands, rather than through any direct access to the central Oregon obsidian source.

The artifacts reported therefore likely reflect the existence of continent-wide social networks that extended west-to-east across the recently deglaciated landscapes of North America at the end of the Pleistocene. In other geographic areas, e.g. Alaska, it has been noted that recently deglaciated landscapes are productive new lands which were often exploited by small, highly mobile bands utilizing a miniaturized lithic technology with micro-blades [26–31]. While lithic miniaturization is a global phenomenon in the Early Holocene [32–36], the North American cases, including this new find from Lake Huron, seem particularly suited to the habitation of new lands exposed during glacial retreat. It is tempting to view the long-distance west-to-east movement of obsidian reported here as being channeled along these recently deglaciated landscapes.

Given the evidence at hand, we cannot determine whether the obsidian came to the Great Lakes as a chance event or was part of a more frequent and regular occurrence. While the finds likely reflect the existence of an extensive network of contacts along recently deglaciated land-scapes at the end of the Pleistocene, it is impossible to know whether the Lake Huron peoples actually knew where the exotic stone came from. What we can say with confidence is that there is no plausible natural process that can account for the presence of the obsidian flakes in this location.

The Lake Huron finds fit within the broader, global context of obsidian movement generally, and the long-distance movement of raw materials in Late Pleistocene North America more specifically. <u>Table 3A</u> provides a global sample of long-distance movement of obsidian. Significantly, the longest reported distances of movement involve the use of boats in Melanesia and Northeast Asia, suggesting that boat travel and transport aids in the long-distance movement of goods.

The Lake Huron specimens date to the Late Pleistocene/Early Holocene in North America, a time of Paleoindian occupation–an archaeological culture which is known for the long-distance movement of high-quality tool stone [37,38,45]. While obsidian is noted in some assemblages, the raw materials that traveled the farthest distances are flint and chert, with some items moving upwards of 1500 km (Table 3B). These examples of long-distance movement of both obsidian generally, and flint more locally demonstrate that the Lake Huron samples are some of the longest distances recorded while also fitting within the context of hunter-gatherer movement and raw material transport.

Overall, the recovery of these specimens from beneath Lake Huron is significant, as it represents a secure archaeological context and underscores the remarkable potential of underwater investigations. It is likely that additional research underwater, as well as targeted research on land, will further elucidate the character of Terminal Pleistocene/Early Holocene exchange networks. Regardless of the flakes' use and the frequency of these interactions, the materials themselves represent trans-continental connections spanning from the West Coast to the Great Lakes. These specimens provide greater resolution, as well as greater complexity, to an important and poorly understood time period in the North American past.

Geographic Area	Distance (km)	Reference(s)	
Melanesia and New Zealand	2000 +	[37,38]	
Mexico–Oklahoma	1800	[39]	
Northeast Siberia	1300	[40]	
Idaho-Minnesota	1000	[41]	
Northeast Asia/Japan	800-1000	[3]	
Patagonia	300-1000+	[7]	
Raw Material	Distance (km)	Reference(s)	
Knife River Flint	1500	[42]	
Edwards Plateau Chert	955	[43,44]	
Wyandotte Chert	600	[45,46]	
Alibates Dolomite	584	[44]	
Munsungun Chert	400	[47]	

Table 3. Examples of raw material transport distances. a. Obsidian Transport. b. Paleoindian Long-Distance Movement.

https://doi.org/10.1371/journal.pone.0250840.t003

Supporting information

S1 Table. 14C dates associated with the human occupation on the AAR. (DOCX)

S1 Text. Sample recovery and processing, NAA procedures. (DOCX)

Acknowledgments

The authors gratefully acknowledge the contribution of ProCom divers Tyler Schultz and Michael Courvoisier in the water, and Therese Westman in the laboratory. Figures were produced by John Klausmeyer of the Museum of Anthropological Archaeology, University of Michigan (UMMAA). All necessary permits were obtained for the described study, which complied with all relevant regulations. The excavation was conducted under a permit for archaeological exploration issued by the Michigan Department of Natural Resources and Michigan Historical Center, permit AE 2013–7.

Author Contributions

Conceptualization: John M. O'Shea.

Formal analysis: Brendan S. Nash, Jeffery R. Ferguson, Danielle J. Riebe.

Funding acquisition: John M. O'Shea, Ashley K. Lemke.

Investigation: Brendan S. Nash, Elisabeth P. Sonnenburg, Jeffery R. Ferguson, Alex J. Nyers, Danielle J. Riebe.

Methodology: Jeffery R. Ferguson, Alex J. Nyers.

Project administration: John M. O'Shea, Ashley K. Lemke.

Writing - original draft: John M. O'Shea.

Writing – review & editing: John M. O'Shea, Ashley K. Lemke, Brendan S. Nash, Elisabeth P. Sonnenburg, Jeffery R. Ferguson, Danielle J. Riebe.

References

- 1. Blomster J, Glascock M. Obsidian procurement in formative Oaxaca, Mexico: Diachronic changes in political economy and interregional interaction. J Field Archaeol. 2011; 36(1): 221–41.
- Horejs B, Milić B, Ostmann F, Thanheiser U, Weninger B, Galik A. The Aegean in the early 7th millennium BC: Maritime networks and colonization. J World Prehist. 2015; 28:289–330. https://doi.org/10. 1007/s10963-015-9090-8 PMID: 27453633
- Kuzmin Y. Long-distance obsidian transport in prehistoric northeast Asia. Bull. Indo-Pacific Prehist Assoc. 2012; 32:1–5.
- Dillian C. Current questions and new directions in archaeological obsidian studies. In: Oxford Handbooks Online [Internet]. Oxford: Oxford University Press; 2018. https://doi.org/10.1093/oxfordhb/ 9780199935413.013.2
- Mendelsohn R. Obsidian sourcing and dynamic trade patterns at Izapa, Chiapas, Mexico: 100 BCE-400 CE. J. Archaeol. Sci. Reports. 2018; 20:634–646.
- Pearce E, Moutsiou T. Using obsidian transfer distances to explore social network maintenance in late Pleistocene hunter-gatherers. J. Anthropol Archaeol. 2014; 36:12–20. https://doi.org/10.1016/j.jaa. 2014.07.002 PMID: 25214705
- Stern C. Obsidian sources and distribution in southernmost Patagonia, Quat. Internat. 468, 190–205 (2017).

- Shackley M. Obsidian: Geology and Archaeology in the North American Southwest. Tucson: University of Arizona Press; 2005.
- 9. Cook J. Characterization and distribution of obsidian in Alaska. Arctic Anthropol. 1995; 32(1):92–100.
- 10. Griffin J, Gordus A, Wright G. Identification of the sources of Hopewell obsidian in the Middle West. Am Antiquity. 1969; 34(1):1–14.
- 11. Jones T, Speakman R, Billeck W, Hoard R. A multi-regional obsidian database for the Eastern Plains. Plains Anthropol. 2019; 64(250)143–162.
- Stoltman J, Hughes R. Obsidian in Early Woodland contexts in the Upper Mississippi Valley. Am Antiquity. 2004; 69(4):751–759.
- Roper D, Hughes R. Source analysis of obsidian debitage from two Early Archaic sites in Nebraska. Plains Anthropol. 2014; 59(229):58–69.
- 14. Hughes R. The geological sources for obsidian artifacts from Minnesota archaeological sites. Minn Archaeol. 2007; 66:53–68.
- 15. Norton M. Obsidian research in Tennessee and Alabama. Tenn Archaeol. 2008; 3(2)" 123–130.
- Dillion C, Bello C, Shackley M. Crossing the Delaware: Documenting super-long distance obsidian exchange in the Mid-Atlantic. Archaeol Eastern North Amer. 2007; 35:93–104.
- 17. Baedke S, Thompson C. A 4,700 year record of lake levels and isostasy for Lake Michigan. J Great Lakes Res. 2000; 26:416–426.
- O'Shea J, Meadows G. Evidence for early hunters beneath the Great Lakes. P Natl Acad Sci USA. 2009; 106(25):10120–10123. https://doi.org/10.1073/pnas.0902785106 PMID: 19506245
- O'Shea J, Lemke A, Sonnenburg E, Abbott B. A 9,000 year old caribou hunting structure beneath Lake Huron. P Natl Acad Sci USA. 2014; 111(19):6911–6915. https://doi.org/10.1073/pnas.1404404111 PMID: 24778246
- Lewis C, Heil C, Hubeny J, King J, Moore T, Rea D. The Stanley unconformity in Lake Huron Basin: Evidence for a climate-driven closed lowstand about 7900 14C BP, with similar implications for the Chippewa lowstand in Lake Michigan Basin. J Paleolimnol. 2007; 37:435–453.
- Lewis C. Understanding the Holocene closed-basin phases (lowstands) of the Laurentian Great Lakes and their significance. Geosci Can. 2016; 43:179–197.
- O'Shea J. Constructed Features on the Alpena-Amberley Ridge. In: Sonnenburg E, Lemke A, O'Shea J, editors. Caribou Hunting in the Upper Great Lakes: Archaeological, Ethnographic, and Paleoenvironmental Perspectives. Ann Arbor: University of Michigan Museum of Anthropology; 2015. p. 115–137.
- 23. Lemke A, O'Shea J. The End of an Era? Early Holocene Paleoindian Caribou Hunting in a Great Lakes Glacial Refugium. In: Suárez R, Ardelean C, editors. People and Culture in Ice Age Americas: New Dimensions in Paleoamerican Archaeology. Salt Lake City: University of Utah Press; 2019. P. 156– 171.
- 24. Sonnenburg E. Paleoenvironmental Reconstruction of the Alpena-Amberley Ridge Submerged Landscape during the Lake Stanley Lowstand (8.4–9 ka cal BP), Lake Huron. In: Sonnenburg E, Lemke A, O'Shea J, editors. Caribou Hunting in the Upper Great Lakes: Archaeological, Ethnographic, and Paleoenvironmental Perspectives. Ann Arbor: University of Michigan Museum of Anthropology; 2015. p. 147–164.
- Northwest Research Obsidian Studies Laboratory, Northwest Research U.S. Obsidian Source Catalog (www.sourcecatalog.com) (2020).
- 26. Anderson D D. Microblade traditions in northern Alaska. Arctic Anthropology 1970; VII-2, 2–16.
- 27. Holmes C E. Tanana river valley archaeology circa 14,000 to 9,000 BP. Arctic Anthropology 2001; 38 (2):154–170.
- Potter B A. A first approximation of Holocene inter-assemblage variability in central Alaska. Arctic Anthropology 2008; 45(1):89–113.
- Lee C M, Neeley M, Mitchell M D, Kornfeld M, O'Connor C. Microcores and microliths in northwest Plains and Rocky Mountain front lithic assemblages. Plains Anthropologist 2016; 61(238):136–158.
- Magne M, Hughes R, Kristensen T. Microblade technology, obsidian sourcing, and the Cody Complex in early Holocene Alberta. Plains Anthropologist 2020; 65(254):88–120.
- 31. Lemke A, O'Shea J. The End of an Era? Early Holocene Paleoindian Caribou Hunting in a Great Lakes Glacial Refugium. In Suárez R, Ardelean C F, editors. People and Culture in Ice Age Americas: New Dimensions in Paleoamerican Archaeology. Salt Lake City: University of Utah Press, 2019. pp:156– 171.
- **32.** Hiscock P. Making it small in the Paleolithic: bipolar stone-working, miniature artefacts and models of core recycling. World Archaeology 2014; 47(1):158–169.

- 33. Chun C. The microlithic in China. Journal of Anthropological Archaeology 1984; 3:79–115.
- Pargeter J, Shea J. Going big versus going small: lithic miniaturization in hominin lithic technology. Evolutionary Anthropology 2019; 28:72–85. https://doi.org/10.1002/evan.21775 PMID: 30924224
- Wedaga O., et al, 2019 Microliths in the South Asian rainforest ~45–4 ka: New insights from Fa-Hien Lena Cave, Sri Lanka. Plos One 2019: 14(10): e0222606. https://doi.org/10.1371/journal.pone. 0222606 PMID: 31577796
- Morisaki K, Izuho M, Sato H. Human adaptive responses to environmental change during the Pleistocene–Holocene transition in the Japanese archipelago. In Robinson E, Sellet F, editors. Studies in human Ecology and Adaptation: 91–122. Cham: Springer, 2018. pp.91–122.
- **37.** Ellis C. Measuring Paleoindian range mobility and land-use in the Great Lakes/Northeast. Jour Anth Arch 2011 30(3): 385–401.
- Hofman J. and Blackmar J. A Cody Complex site on the southern Prairie Plains. Plains Anthropologist, 2012 57(224): 393–410.
- Walter R, Jacomb C, Bowron-Muth S. Colonisation, mobility and exchange in New Zealand prehistory. Antiquity 2010; 84 (324):497–513.
- Barker A, Skinner C, Shackley M, Glascock M, and Rogers J. Mesoamerican Origin for an Obsidian Scraper from the Precolumbian Southeastern United States. American Antiquity 2002; 67:103–108.
- **41.** Kuzmin Y, Dyakonov V, Glascock M, Grebennikov A. Provenance analysis of obsidian artifacts from the Indigirka River basin (Northeast Siberia) and the long-distance exchange of raw material in prehistoric Siberian Arctic. Journal of Archaeological Science: Reports 2020; 30 102226.
- 42. Hughes R. The Geologic Sources for Obsidian Artifacts from Minnesota Archaeological Sites. The Minnesota Archaeologist 2007; 66:53–68.
- 43. Kristensen T, Moffat E, Duke M, Locock A, Sharphead C, Ives J. Identifying Knife River Flint in Alberta: A silificified lignite toolstone from North Dakota. Archaeological Survey of Alberta Occasional Paper 2018;No. 38.
- Buchanan B, Hamilton M J, Kilby J. D. The small-world topology of Clovis lithic networks. Archaeological and Anthropological Sciences 2019; 11(7):3537–3548.
- 45. Kilby J DDirection and Distance in Clovis Caching: The Movement of People and Lithic Raw Materials on the Clovis-age Landscape. In Huckell B, Kilby J D, editors. Clovis Caches: Recent Discoveries and New Research. Albuquerque: University of New Mexico Press, 2014.
- Tankersley K B, Holland J H. Lithic procurement patterns at the PaleoCrossing site, Medina County, Ohio Current Research in the Pleistocene 1994; 11:61–63.
- Pelletier B, Robinson B. Tundra, Ice and Pleistocene cape on the Gulf of Main: a case of Paleoindian transhumance. Archaeology of Eastern North America 2005; 33:1653–176.