Distribution of the Brown Tide Picoplankter *Aureococcus anophagefferens* in Western New York Bight Coastal Waters

by

John B. Mahoney, Dorothy Jeffress, Christine Zetlin, Paul S. Olsen, Helen Grebe, and Jasen Brooks

August 2003

Recent Issues in This Series

- 02-12 Proceedings of the Fifth Meeting of the Transboundary Resources Assessment Committee (TRAC), Woods Hole, Massachusetts, February 5-8, 2002. By R.N. O'Boyle and W.J. Overholtz, TRAC co-chairmen. [A report of Transboundary Resources Assessment Committee Meeting No. 5]. September 2002.
- 02-13 Report of the 35th Northeast Regional Stock Assessment Workshop (35th SAW): Public Review Workshop. [By Northeast Regional Stock Assessment Workshop No. 35.] September 2002.
- 02-14 Report of the 35th Northeast Regional Stock Assessment Workshop (35th SAW): Stock Assessment Review Committee (SARC) Consensus Summary of Assessments. [By Northeast Regional Stock Assessment Workshop No. 35.] September 2002.
- 02-15 Report of the Workshop on Trawl Warp Effects on Fishing Gear Performance, Marine Biological Laboratory, Woods Hole, Massachusetts, October 2-3, 2002. [By Workshop on Trawl Warp Effects on Fishing Gear Performance, Marine Biological Laboratory, Woods Hole, Massachusetts, October 2-3, 2002.] October 2002.
- 02-16 Assessment of 20 Northeast Groundfish Stocks through 2001: A Report of the Groundfish Assessment Review Meeting (GARM), Northeast Fisheries Science Center, Woods Hole, Massachusetts, October 8-11, 2002. [By Groundfish Assessment Review Meeting, Northeast Fisheries Science Center, Woods Hole, Massachusetts, October 8-11, 2002.] October 2002.
- 03-01 Manuscript/Abstract/Webpage Preparation, Review, & Dissemination: NEFSC Author's Guide to Policy, Process, and Procedure. By J.A. Gibson, T.L. Frady, E.L. Kleindinst, and L.S. Garner. January 2003.
- 03-02 Stock Assessment of Yellowtail Flounder in the Southern New England Mid-Atlantic Area. By S.X. Cadrin. [A report of Northeast Regional Stock Assessment Workshop No. 36.] February 2003.
- 03-03 Stock Assessment of Yellowtail Flounder in the Cape Cod Gulf of Maine Area. By S.X. Cadrin and J. King. [A report of Northeast Regional Stock Assessment Workshop No. 36.] February 2003.
- 03-04 **Report of the 36th Northeast Regional Stock Assessment Workshop (36th SAW): Public Review Workshop.** [By Northeast Regional Stock Assessment Workshop No. 36.] February 2003.
- 03-05 **Description of the 2002 Oceanographic Conditions on the Northeast Continental Shelf.** By M.H. Taylor, C. Bascuñán, and J.P. Manning. March 2003.
- 03-06 Report of the 36th Northeast Regional Stock Assessment Workshop (36th SAW): Stock Assessment Review Committee (SARC) Consensus Summary of Assessments. [By Northeast Regional Stock Assessment Workshop No. 36.] March 2003.
- 03-07 **Implementation of Electronic Logbook Reporting in a Squid Bottom Trawl Study Fleet during 2002.** By L.C. Hendrickson, D.A. Hiltz, H.M. McBride, B.M. North, and J.E. Palmer. April 2003.
- 03-08 Northeast Fisheries Science Center Publications, Reports, and Abstracts for Calendar Year 2002. By L. Garner and J.A. Gibson. July 2003.
- 03-09 Stock Assessment of Summer Flounder for 2003. By M. Terceiro. August 2003.
- 03-10 Comparison of Invertebrate Abundances in Four Bays of the Northeastern United States: Two Bays with Sparse Quahogs and Two Bays with Abundant Quahogs. By C.L. MacKenzie, Jr. August 2003.
- 03-11 Accuracy Enhancement of Microscope Enumeration of Picoplankter *Aureococcus anophagefferens*. By J.B. Mahoney, D. Jeffress, J. Bredemeyer, and K. Wendling. August 2003.
- 03-12 **A Taxonomy of World Whaling: Operations, Eras, and Data Sources.** By R.R. Reeves and T.D. Smith. August 2003.

Distribution of the Brown Tide Picoplankter *Aureococcus anophagefferens* in Western New York Bight Coastal Waters

by

John B. Mahoney^{1,5}, Dorothy Jeffress^{2,6}, Christine Zetlin¹, Paul S. Olsen^{3,7}, Helen Grebe^{4,8}, and Jasen Brooks¹

Affiliations:

¹National Marine Fisheries Serv., 74 Magruder Rd., Highlands, NJ 07732 ²National Marine Fisheries Serv., 212 Rogers Ave., Milford, CT 06460 ³New Jersey Dept. of Environmental Protection, 35 Arctic Pkwy., Trenton, NJ 08625 ⁴U. S. Environmental Protection Agency, 2890 Woodbridge Ave., Edison, NJ 08837

E-Mail Addresses: ⁵john.mahoney@noaa.gov ⁶dorothy.jeffress@noaa.gov ⁷paul.olsen@dep.state.nj.us ⁸grebe.helen@ epa.gov

> U.S. DEPARTMENT OF COMMERCE National Oceanic and Atmospheric Administration National Marine Fisheries Service Northeast Fisheries Science Center Woods Hole, Massachusetts

> > August 2003

Northeast Fisheries Science Center Reference Documents

This series is a secondary scientific series designed to assure the long-term documentation and to enable the timely transmission of research results by Center and/or non-Center researchers, where such results bear upon the research mission of the Center (see the outside back cover for the mission statement). These documents receive internal scientific review but no technical or copy editing. The National Marine Fisheries Service does not endorse any proprietary material, process, or product mentioned in these documents.

All documents issued in this series since April 2001, and several documents issued prior to that date, have been copublished in both paper and electronic versions. To access the electronic version of a document in this series, go to *http://www.nefsc.noaa.gov/nefsc/publications/series/ crdlist.htm*. The electronic version will be available in PDF format to permit printing of a paper copy directly from the Internet. If you do not have Internet access, or if a desired document is one of the pre-April 2001 documents available only in the paper version, you can obtain a paper copy by contacting the senior Center author of the desired document. Refer to the title page of the desired document for the senior Center author's name and mailing address. If there is no Center author, or if there is corporate (*i.e.*, non-individualized) authorship, then contact the Center's Woods Hole Laboratory Library (166 Water St., Woods Hole, MA 02543-1026).

This document's publication history is as follows: manuscript submitted for review --August 22, 2003; manuscript accepted through technical review -- August 22, 2003; manuscript accepted through policy review -- August 27, 2003; and camera-ready copy submitted for publication -- August 27, 2003. This document may be cited as:

Mahoney, J.B.; Jeffress, D.; Zetlin, C.; Olsen, P.S.; Grebe, H.; Brooks, J. 2003. Distribution of the brown tide picoplankter *Aureococcus anophagefferens* in western New York Bight coastal waters. *Northeast Fish. Sci. Cent. Ref. Doc.* 03-13; 23 p. Available from: National Marine Fisheries Service, 166 Water St., Woods Hole, MA 02543-1026.

Table of Contents

ABSTRACT	iv
INTRODUCTION	1
MATERIALS AND METHODS	2
RESULTS	3
New Jersey Coastal Ocean Sites	
New Jersey Bay and Intracoastal Sites	
Western Long Island South Shore Sites	
Salinity and Temperature Conditions	4
DISCUSSION	4
Recommendations	7
IN MEMORIAM	7
ACKNOWLEDGMENTS	7
LITERATURE CITED	8

Tables

Table 1. A. d	anophagefferens presence in Atlantic Ocean locales along the coast of New Jersey 10
	anophagefferens incidence in Delaware Bay (DB) locales, intracoastal waterway locales south of Little Harbor, and Hudson-Raritan estuary with adjacent riverine locales
Table 3. A. d	anophagefferens incidence at Nassau County, NY, estuarine and coastal sites in June 2001 16
	Figures
Figure 1.	Map of western New York Bight showing locations of sampling sites; site numbers are the same as those in Tables 1-3. Numbers are assigned by latitude, from south to north
Figure 1A.	Map of southern New Jersey coastal region, from Delaware Bay to the southern shore of Great Bay, sampling sites named
Figure 1B.	Map of central New Jersey coastal region, south shore of Great Bay to Mantoloking, sampling sites named
Figure 1C.	Map of northern New Jersey coastal region, from Shark River to the Hudson-Raritan estuary, sampling sites named
Figure 1D.	Map of southern shore of western Long Island, NY, sampling sites named

ABSTRACT

Incidence of the picoplankter Aureococcus anophagefferens in eastern Long Island, NY, has been thoroughly documented since its blooms, or "brown tides", began there in1985. In contrast, definitive information on incidence of A. anophagefferens in the western or New Jersey side of the New York Bight lagged considerably. None was available until surveys along the northeast U.S. coast in 1988 and 1990 by other investigators detected the species in New Jersev bays and ocean coastal waters from the Hudson-Raritan estuary south to Great Bay (approximately central on the New Jersey coast). Confirmation of an A. anophagefferens bloom in New Jersey, this in the Barnegat Bay-Little Egg Harbor estuarine system, was delayed until 1995 although earlier episodes were suspected. To obtain more comprehensive and current information on A. anophagefferens distribution and potential for its blooms in the western Bight, we surveyed for it in coastal waters from Delaware Bay to the Hudson-Raritan estuary, and in western Long Island (Nassau County, NY) south shore locales, during 1997 to 2001. Results showed persistence of the species in New Jersey locales where found by the 1988,1990 surveys, and expansion of its range southward in New Jersey coastal waters since 1990. Year-to-year difference in incidence in waters south of Great Bay was noted, with much greater incidence in1999, a year when it bloomed primarily in the Barnegat Bay-Little Egg Harbor system and Great Bay, than in1998, a non-bloom year. Cell numbers in1999 in New Jersey southern estuarine waters were below reported detrimental level $(3.5 \times 10^4 \text{ cells ml}^{-1})$ at most sites surveyed, but at three sites to approximately six km south of Great Bay concentrations ranged 2-2.8 x 10⁶ cells ml⁻¹. This was the first confirmed bloom occurrence south of Great Bay. Although having a history of intense blooms of other phytoplankton species, the Hudson-Raritan estuary does not appear to be a system where brown tide might be expected.

KEY WORDS: Harmful algal blooms, brown tide distribution, New York Bight, Aureococcus anophagefferens.

INTRODUCTION

Intense blooms of a previously unidentified picoplankter in New York Bight coastal waters were reported first in the mid-1980's in eastern Long Island bays, including the easternmost Gardiners Bay-Peconic Bay system, and bays along the southeastern shore including Shinnecock Bay, Moriches Bay, and Great South Bay (Nuzzi, 1995; Bricelj and Lonsdale, 1997). The causative picoplankter was described and named Aureococcus anophagefferens by Sieburth et al. (1988). Early recognition of severe detriment of the eastern Long Island blooms, or "brown tides", to bay scallop, Argopecten irradians, and other components of the biota (Bricelj and Kuenster, 1989) resulted in considerable timely attention to these blooms. Examination of brown tide as a regional phenomenon has been inadequate, however, despite a documented 1985 A. anophagefferens bloom in Narragansett Bay, RI (Smayda and Villareal, 1989). A. anophagefferens incidence information for the western or New Jersey side of the New York Bight was lacking completely until Anderson et al.(1993) provided limited data. A 1995 brown tide episode was the first confirmed in the western Bight (Nuzzi et al., 1996); such confirmation may have been delayed for a decade. New Jersey possibly experienced A. anophagefferens blooms in 1985-1987 but the dominant picoplankter was not identified definitively (Olsen, 1989). A. anophagefferens could not be distinguished reliably from similar picoplankters using light microscopy. Means for positive identification of the species was not available to monitoring agencies until Anderson et al.(1989) developed an immunofluorescence protocol for this.

The goal of the Anderson et al. (1993) surveys for A. anophagefferens along the northeast U.S. coast in1988 and 1990 was to determine its distribution beyond the eastern Long Island embayments bloom loci. The southerly limit of the 1988 survey was Barnegat Bay at Manahawkin, New Jersey; their 1990 survey extended to Chesapeake Bay. They found the species in New Jersey bays and ocean coastal waters from the Hudson-Raritan estuary south to the Barnegat Bay-Great Bay sector (approximately central on the New Jersey coast). In 1988, New Jersey samples were collected on September 20, well past the usual time for primary bloom development and maxima (May-June). Nevertheless, alarming levels of A. anophagefferens (3.5-14.1 x 10⁴ cells ml⁻¹) were detected in southern Barnegat Bay. Brownish water discoloration characteristic of an *A. anophagefferens* bloom was not observed in the bay in 1988 (Olsen, unpublished data). Such discoloration is evident when A. anophagefferens cell numbers are $> -2.0 \times 10^5 \text{ ml}^{-1}$ (Nuzzi, personal communication). If a low level bloom occurred there in 1988 it likely was masked, because total picoplankton concentrations (likely dominated by Nannochloris atomus) approximated 2.0 x 10⁶ cells ml⁻¹ and A. anophagefferens when assessed comprised only ~7.5% of the picoplankton (Olsen, 1989). The Anderson et al.1990 survey sampling again was post-bloom maximum time, August 29, and when water temperature likely was unfavorably high for A. anophagefferens (i.e. >26°C). They detected the species in low numbers (highest, 216 cells ml⁻¹) in several Barnegat Bay locales and in Great Bay, but not between Great Bay and Chesapeake Bay.

Anderson et al. (1993) concluded that the widespread distribution of *A. anophagefferens* they found in waters far from the eastern Long Island, New York, population "center" suggests

that numerous areas have the potential for destructive brown tides. They recommended continued monitoring for the species. We conducted surveys for *A. anophagefferens* in 1997 to 2001 from Delaware Bay to western Long Island, to update and expand information on distribution of the species in this area, and to identify additional locales where its blooms might be expected. We report the initial *A. anophagefferens* distribution information for western Long Island; Nuzzi (personal communication) had advised there was a dearth of such information. This report excludes *A. anophagefferens* incidence information for the brown tide-prone Barnegat Bay-Little Egg Harbor system (Mahoney et al., 1999) which will be reported separately.

MATERIALS AND METHODS

The New York Bight is bounded by easternmost Long Island on the north and southernmost New Jersey on the west. Surveys for *A. anophagefferens* were conducted on an irregular basis in coastal ocean waters, embayments, and intracoastal waters of New Jersey and western Long Island during 1997-2001. The initial survey, in July 1998, was of bay and intracoastal waterway sites from Delaware Bay to the Hudson-Raritan estuary, excluding the Barnegat Bay-Little Egg Harbor system. Survey of such sites from Delaware Bay to Great Bay was repeated on September 30, 1998, June 14-16, 1999, and May 31, 2000. Samples were collected occasionally at nine New Jersey intracoastal and bay sites and thirteen New Jersey coastal ocean sites between 1995 and 2000. A total of 14 western Long Island estuarine and coastal ocean sites were sampled in June 2001. Survey sites are shown in Figure 1 (survey area with sites numbered), and Figures 1A, 1B, 1C, and1D (survey area regions with sites numbered and named). Combined letter/number designations in parentheses denote standard U. S. Environmental Protection Agency (EPA) sampling stations. Figure site numbers correspond to site numbers in Tables 1, 2 and 3.

Bay water samples primarily were collected from docks along shore with a Niskin bottle at ~0.5 m depth. Offshore bay samples were collected by helicopter (EPA, Region II) with a Kemmerer bottle at ~1.0 m depth. Helicopter collections (same depth and method) also provided coastal ocean samples, from ~0.4 km to ~1.6 km from shore. Water salinity and temperature measurements were made by personnel of various agencies and by different means. Salinity was measured by Yellow Springs Instrument Co. meter or refractometer, and is expressed as practical salinity units (PSU), equivalent to parts per thousand ($^{0}/_{00}$). Water temperature measurements were made variously by meter (Orion Model 265; Hanna Model HI 9060) and thermometer.

Sample handling, preservation and immunofluorescence protocol for *A. anophagefferens* identification and enumeration basically were that of Anderson et al. (1989, 1993). Bureau of Marine Research, Suffolk County, NY, Department of Health Services (SCDHS) enumerated *A. anophagefferens* in 1995 samples and some 1997 samples. Otherwise, *A. anophagefferens* enumerations were done at the James J. Howard Marine Sciences Laboratory (HL). SCDHS provided initial training and continuing advice in the immunofluorescence protocol to HL personnel. *A. anophagefferens* identification and enumeration was confirmed periodically

between the two labs. *A. anophagefferens* population levels at collection sites are provided in Tables 1, 2 and 3, along with associated water temperature and salinity when available. Sample immunofluorescence preparations were scanned for presence of *A. anophagefferens* prior to enumeration. When the species was seen during the scan but not during enumeration its presence "P" is tabulated. Bricelj et al. (2001) reported that *A. anophagefferens* concentrations as low as 3.5×10^4 cells ml⁻¹ reduced feeding of juvenile hard clam, *Mercenaria mercenaria*. This level will be referred to in regard to relevance of *A. anophagefferens* population levels detected.

RESULTS

New Jersey Coastal Ocean Sites

Atlantic Ocean coastal waters, from off Cape May Point, southernmost on the New Jersey ocean shore, to the northern ocean shore off Monmouth Beach (Figure 1), were sampled irregularly during May through August, 1997 to 2000. One site also was sampled in 1995. Sites included some ~ 1.6 km from shore as well as the majority which were ~ 0.4 km from shore. Results are shown in Table 1. A. anophagefferens was found at least part of the time at all sites; levels ranged to 4.6 x 10³ cells ml⁻¹ (site 3, off Cape May Point, Figure 1A) but predominantly were ≤ 300 cells ml⁻¹ over the several years of the study. Highest levels of the species were found in southern coast and mid-coast sites (sites 3, 39, 45) in 1999. This was concurrent with or shortly after an intense bloom in the Barnegat Bay-Little Egg Harbor system, Great Bay, and some contiguous bays to the south (Figure 1B). Sites sampled in multiple years (sites 3, 49, 54), with the exception of site 3 in1995, had presence of A. anophagefferens each year. The greatest year-to-year change in abundance was at site 3. Sites 49 and 54, sampled multiple times during particular years, had varied same-year A. anophagefferens presence, i.e., from 0 to ~300 cells ml⁻¹. Comparison of geometric means of cell levels (multiple enumerations for individual sites were averaged) at southern shore sites (Cape May to Atlantic City - sites 3, 5, 12, 13, 17, 19) and northern shore sites (Manasquan to Monmouth Beach - sites 49, 50, 54) shows comparable levels, 149 vs. 151cells ml⁻¹.

New Jersey Bay and Intracoastal Sites

Survey for *A. anophagefferens* in New Jersey bay or intracoastal waters, excluding the Barnegat Bay-Little Egg Harbor system and Great Bay (excepting southern shore) (Figure 1B), primarily was done irregularly during May-September, 1997-2000. Results are shown in Table 2. The species was present from Delaware Bay to the Hudson-Raritan estuary at most sites, most of the time. It was detected more in the southern region, from Delaware Bay to the southern shore of Great Bay (Figure 1A), than in the northern region, from Shark River to the Hudson-Raritan estuary (Figure 1C). *A. anophagefferens* was found at 16 of 20 sites in the southern region (sites 1-26), whereas in the northern region (sites 51-71) the species was found at only eight (sites 51, 55, 62, 63, 64, 66, 69, 71) of 20 sites. However, 17 of the latter were sampled only in1998, a non-bloom year, but15 of 20 southern sites were sampled in one or more bloom years, i.e., 1995, 1997, 1999, 2000. Instances of non-detection in the southern

region during the course of the surveys were associated with sites sampled only in1998 (sites 8, 12, 20, 22). In 1998, the species was found at only six (sites 1, 6, 14, 15, 23, 24) of 15 sites sampled in the southern region, although at site 15, Great Egg Inlet, it was found in three samplings over a month. In contrast, in 1999 it was present at all southern region sites. Cell levels at seven of 10 southern region sites (sites 6, 9, 10, 14, 15, 18, 24) sampled in 1999 and at least one other bloom year, e.g. 2000, were highest in 1999; at two sites (sites 4,16) levels were higher in 2000, and at one site (site 5) levels for 1999 and 2000 were low and comparable. Sites in the Hudson-Raritan estuary (Fig.1C, Table 2, sites 62 to 71) primarily were sampled in May through August, 1997, 1998. We confirm presence of the species in Sandy Hook Bay (sites 62-64, 66, 69) reported by Anderson et al.(1993) and also report its presence in Raritan Bay (site 71).

Data for Oyster Creek at the south shore of Great Bay (Site 27) are included in Table 2, although this bay is considered in the central region. Shown is that *A. anophagefferens* was undetected there in a single September 1998 sample, a high level (1.7×10^6 cells ml⁻¹) was present in June 1999, and low levels ≤ 1000 cells ml⁻¹ were present in June-August 2000.

A. anophagefferens population levels in1999 were below reported minimum detrimental level $(3.5 \times 10^4 \text{ cells ml}^{-1})$ at most sites, but three sites to approximately six km south of Great Bay, i.e., Reed Bay, Perch Cove and Obes Thorofare, Brigantine (Fig. 1A; Table 2, sites 24, 25, 26) had concentrations ranging 2-2.8 x 10^6 cells ml⁻¹.

Western Long Island South Shore Sites

A. anophageffens was present at all 14 western Long Island south shore sites (Table 3, sites 72-85) sampled during the first three weeks of June, 2001. At 13 of these sites, sampled multiple times, cell levels increased slightly during the month. Highest cell levels (~1000-2000 cells ml⁻¹) were found in coastal ocean samples from the vicinity of Jones Inlet (sites 3, 74, 75); considerably lower levels were found in this Inlet (site 78).

Salinity and Temperature Conditions

Encompassing open ocean and estuarine locations from Portsmouth, New Hampshire to the Chesapeake Bay, Anderson et al. (1993) detected *A. anophageffens* in waters having salinities ranging from18-32 PSU. In our western New York Bight surveys we detected it in a similar salinity range: 18.5-34 PSU; the temperatures of waters we found it in ranged 14.1-28.3°C.

DISCUSSION

Prior to the surveys we report, the only available *A. anophagefferens* incidence information for the western New York Bight was that of Anderson et al. (1993) who provided data from single samplings of five sites in September 1988 and eight sites in August 1990. Our results are insufficiently comprehensive to support conclusions about *A. anophagefferens* population dynamics in western New York Bight waters, but are a substantial increase in incidence information. It is clear now that the species is distributed along the whole coast of New Jersey, in coastal ocean waters, and especially in certain embayments. It appears to be firmly established in some embayments as a constituent of the phytoplankton community. *A. anophagefferens* does not flourish unless environmental conditions are suitable. Comparison of 1998 and 1999 incidences shows that distribution of the species, and suitability of a body of water to support high concentrations of the species, are best gauged when regional environmental conditions are favorable. Our results also show that single assessments of incidence can be unreliable, and multiple assessments through a growing season are necessary.

In New Jersey coastal ocean waters A. anophagefferens evidenced consistent presence in relatively low abundance (usually ≤ 300 cells ml⁻¹). Although detected at ~5000 cells ml⁻¹ at a coastal ocean site in June, 1999 - when it bloomed intensely in the Barnegat Bay-Little Egg Harbor system, Great Bay, and some contiguous bays to the south - it was never found in high abundance in ocean waters. Difference in mean levels between New Jersey southern and northern coastal ocean waters was not apparent. Comparison of limited data available from a decade earlier suggests little change in levels of the species; Anderson et al.(1993) reported levels of 49 and 243 cells ml⁻¹, respectively, at two New Jersey coastal ocean sites in their 1990 survey. Presence of *A. anophagefferens* along the northern half of the New Jersey ocean shore detected by Anderson et al. (1993) in their 1990 survey, is confirmed to the year 2000. Anderson et al. (1993) did not detect the species south of Great Bay, NJ. The present study, therefore, extends its known range in western New York Bight coastal ocean waters south to Delaware Bay. It is noted that in 1998, a non-bloom year, all five coastal sites south of Atlantic City sampled had presence of A. anophagefferens (range 36-118 cells ml⁻¹), whereas only one of six intracoastal sites in this area had it present, and this below detection level for enumeration.

Sampling the southern region in bloom years (1995, 1997, 1999, 2000) and sampling the northern region primarily in1998, a non-bloom year, likely skewed results but, nevertheless, the data do suggest greater incidence in the southern region. Supporting this is that there are more bodies of water potentially of high suitability for the species in the southern coastal region than in the northern coastal region. Central on the New Jersey coast, the Barnegat Bay-Little Egg Harbor estuarine system, New Jersey's principal barrier island system, has a history of brown tide occurrence. South of this system, a similar complex of bays or "sounds" connected by intracoastal channels (including the Intracoastal Waterway) extends along the New Jersey coast. In contrast, to the north, the Metedeconk River, Manasquan River and Shark River are the only sizeable estuarine waters between Barnegat Bay and the Hudson-Raritan estuarine system. Generally higher incidence of A. anophagefferens in the southern region in1999, relative to other bloom years, suggests especially favorable conditions that year. Higher incidence and occurrence of its blooms in certain New Jersey embayments follows a similar pattern of its incidence and blooms on Long Island. Paralleling its distribution in abundance on Long Island being limited to embayments and barrier island systems in the eastern region, at distance from the Hudson-Raritan estuary and adjacent waters, greatest incidence and abundance in New Jersey was found in the central and southern coast regions.

During the June1999 *A. anophagefferens* bloom, high levels (2-2.8 x 10^6 cells ml⁻¹) were detected, to approximately six km south of Great Bay, in Reed Bay, Perch Cove and Obes Thorofare, Brigantine. This was the first confirmed bloom occurrence south of Great Bay. These cell levels are comparable to the maximum reported for eastern Long Island (Bricelj and Lonsdale, 1997). Because Absecon Bay is directly contiguous with Reed Bay, the bloom likely was present there also, but Absecon Bay unfortunately was not sampled at the time. A June 1999 level of 2.5 x 10^4 cells ml⁻¹ detected in Beach Thorofare at Atlantic City (Table 2, site 21), about 13 km south of Great Bay, is further evidence of southward occurrence of the bloom. This population was below reported detrimental level when sampled. However, *A. anophagefferens* concentration can approximately double in a day (Dzurica et al., 1989). Beach Thorofare is contiguous with Absecon Bay on its south side; the elevated level detected in the Thorofare supports suspicion that the species bloomed in Absecon Bay. The comparably high *A. anophagefferens* level (1.7 x 10^6 cells ml⁻¹) at Oyster Creek at the south shore of Great Bay at this time suggests continuity of the bloom in the Barnegat Bay-Little Egg Harbor system with bloom occurrence to the south.

The Hudson-Raritan estuary, where high primary productivity is characteristic (O'Reilly et al., 1976), and where intense blooms of various phytoplankton species have recurred over the last several decades (Olsen and Mahoney, 2001), does not appear to be a system where brown tide might be expected. *A. anophagefferens* has been present in the estuary for at least nine years (Anderson et al.,1993) and was detected there only in relatively low numbers in years when it was blooming in the Barnegat Bay-Little Egg Harbor system. Its long term-presence but apparent inability to bloom in the Hudson-Raritan estuary, suggests water quality unfavorable to the species may be a factor. Steele et al. (1989) found *A. anophagefferens* to be among the most sensitive species of marine flora and fauna tested to organic and metal toxicants, e.g., it is very sensitive to copper. Bioassay studies in 1982 indicated that this estuary is not generally suitable for the toxic dinoflagellate *Gonyaulax tamarensis* (*=Alexandrium tamarense*) (Mahoney et al., 1988).

Comparison of *A. anophagefferens* incidence from a non-bloom year and a bloom year suggests that *A. anophagefferens* regulation can be general from Barnegat Bay south to Cape May at least, and not specific to the Barnegat Bay-Little Egg Harbor-Great Bay system where it flourishes best. The western Long Island incidence data are limited but serve to begin to close an information gap. A possible explanation for the higher June, 2001 levels in western Long Island coastal ocean sites (74. 75, 76) relative to estuarine sites is that a minor bloom (cell concentration to 4.6 x 10⁵ cells ml⁻¹; Nuzzi, unpublished data) occurred at the same time in mid- to western Great South Bay and bloom water may have flowed westward from Fire Island Inlet. Levels of *A. anophagefferens* in Long Island and New Jersey coastal ocean waters were roughly comparable.

Recommendations

Because an intense bloom of *A. anophagefferens* is not necessary for detrimental effects, in addition to bloom centers monitoring should be conducted in areas that have history or apparent potential for supporting levels of the species $\ge 3.5 \times 10^4 < 2.0 \times 10^5$ cells ml⁻¹.

The Hudson-Raritan estuary and western Long Island bays apparently have never experienced brown tides but are proximal to areas where brown tides recur. Because at least some of these waters characteristically support high primary productivity and factors regulating bloom occurrence may change, regular survey of these waters is recommended.

IN MEMORIAM

One of the authors, Christine Zetlin, is recently deceased. She is missed by her colleagues. Typical of her research dedication, she contributed to this report while seriously ill.

ACKNOWLEDGMENTS

We thank the personnel of the Bureau of Marine Resources, Suffolk County, NY, Department of Health Services, particularly R. Nuzzi and J. Bredemeyer, for training James J. Howard Marine Sciences Laboratory personnel in *A. anophagefferens* enumeration and contributing some of the incidence data. We thank members of the USEPA, Region II, Surveillance and Monitoring Branch, for helicopter water sample collections over the course of the study. E. Cosgrove, Monmouth County, NJ, Department of Health, provided some of the water temperature data. We thank K. Wendling for technical assistance and A. Kalbach for assistance with figure preparation.

LITERATURE CITED

- ANDERSON, D.M., D.M. KULIS, and E.M. COSPER. 1989. Immunofluorescent detection of the brown tide organism *Aureococcus anophagefferens*. Pp. 213-228 in Cosper, E.M., V.M. Bricelj, and E.J. Carpenter (eds). *Novel Phytoplankton Blooms: Causes and Impacts of Recurrent Brown Tides and Other Unusual Blooms*. Springer-Verlag, Berlin.
- ANDERSON, D. M., B. A. KEAFER, D. M. KULIS, R. M. WATERS AND R. NUZZI. 1993. An immunofluorescent survey of the brown tide chrysophyte *Aureococcus anophagefferens* along the northeast coast of the United States. J. Plank. Res. 15:563-580.
- BRICELJ, V.M. AND S.H. KUENSTER. 1989. Effects of the "brown tide" on the feeding, physiology and growth of bay scallops and mussels. Pp. 491-508 in Cosper, E.M., V.M. Bricelj, and E.J. Carpenter (eds.). Novel Phytoplankton Blooms: Causes and Impacts of Recurrent Brown Tides and Other Unusual Blooms. Springer-Verlag, Berlin.
- BRICELJ, V. M. AND D. J. LONSDALE. 1997. Aureococcus anophagefferens: Causes and consequences of brown tides in U. S. mid-Atlantic coastal waters. Limnol. Oceanogr. 42 (5, part 2): 1023-1038.
- BRICELJ, V. M., S. P. MACQUARRIE AND R. A. SCHAFFNER. 2001. Differential effects of *Aureococcus anophagefferens* isolates ("brown tide") in unialgal and mixed suspensions on bivalve feeding. *Mar. Biol.* 139:605-615.
- DZURICA, S., C. LEE, E. M. COSPER, AND E. J. CARPENTER. 1989. Role of environmental variables, specifically organic compounds and micronutrients, in the growth of the chrysophyte *Aureococcus anophagefferens*. Pp. 229-252 *in* Cosper, E. M., V. M. Bricelj, and E. J. Carpenter (eds.). *Novel Phytoplankton Blooms: Causes and Impacts of Recurrent Brown Tides and Other Unusual Blooms*. Springer-Verlag, Berlin.
- MAHONEY, J. B., D. HOLLOMON, AND R. WALDHAUER. 1988. Is the lower Hudson-Raritan estuary a suitable habitat for *Gonyaulax tamarensis? Mar. Ecol. Prog. Ser.* 49:179-186.
- MAHONEY, J. B., D. JEFFRESS, J. BREDEMEYER, P. OLSEN. 1999. Aureococcus anophagefferens brown tide in New Jersey. Pp. 76-81 in Martin, J. L., and K. Haya (eds.) Proceedings of the Sixth Canadian Workshop on Harmful Marine Algae. Canadian Technical Report of Fisheries and Aquatic Sciences No. 2261.
- NUZZI, R. 1995. The brown tide an overview . Pp. 13-23 *in* McElroy, A. (ed.). *Proceedings of The Brown Tide Summit.* Publ. No. NYSGI-W-95-001, New York Sea Grant Institute.

- NUZZI, R., P. OLSEN, J. B. MAHONEY, AND G. ZODL. 1996. The first *Aureococcus* anophagefferens brown tide in New Jersey. Harmful Algae news, IOC Newsletter No. 15.
- OLSEN, P. 1989. Development and distribution of a brown water algal bloom in Barnegat Bay, New Jersey, with perspective on resources and other red tides in the region. Pp. 189-212 in Cosper, E. M., V. M. Bricelj, and E. J. Carpenter (eds.) Novel Phytoplankton Blooms: Causes and Impacts of Recurrent Brown Tides and Other Unusual Blooms. Springer-Verlag, Berlin.
- OLSEN, P. S. AND J. B. MAHONEY. 2001. Phytoplankton in the Barnegat Bay-Little Egg Harbor estuarine system: species composition and picoplankton bloom development. *J. Coast. Res. Special Issue* No. 32: 115-143.
- O'REILLY, J., J. P. THOMAS AND C. EVANS. 1976. Annual primary production (nanoplankton, netplankton, dissolved organic matter) in the Lower New York Bay. Pp. 1-39 in McKeon, W. H, and G. J. Lauer (eds.) Proceedings of the Fourth Symposium on Hudson River Ecology. Hudson River Environmental Society, Inc., New York.
- SIEBURTH, J. McN., P.W. JOHNSON, AND P.E. HARGRAVES. 1988. Ultrastructure and ecology of *Aureococcus anophagefferens* gen. et sp. nov. (Chrysophyceae): the dominant picoplanker during a bloom in Narragansett Bay, Rhode Island, Summer 1985. J. Phycol. 24:426-425.
- SMAYDA, T. J. AND T. A. VILLAREAL. 1989. The 1985 "Brown Tide" and the open phytoplankton niche in Narragansett Bay during summer. Pp. 159-188 in Cosper, E. M., V. M. Bricelj, and E. J. Carpenter (eds.) Novel Phytoplankton Blooms: Causes and Impacts of Recurrent Brown Tides and Other Unusual Blooms. Springer-Verlag, Berlin.
- STEELE, R. L., L. C. WRIGHT, G. A. TRACEY AND G. B. THURSBY. 1989. Brown tide bioassay: growth of Aureococcus anophagefferens Hargraves et Sieburth in various known toxicants. Pp. 253-264 in Cosper, E. M., V. M. Bricelj, and E. J. Carpenter (eds.) Novel Phytoplankton Blooms: Causes and Impacts of Recurrent Brown Tides and Other Unusual Blooms. Springer-Verlag, Berlin.

Table 1. *A. anophagefferens* presence at Atlantic Ocean sites along the coast of New Jersey. Temperature data indicated to be approximate (~) were provided by Monmouth County, NJ, Department of Health for sampling sites in the general area and within two days of USEPA sampling for *A. anophagefferens*. "P" indicates present but not detected during enumeration.

(Site #)/Shore Location	EPA Sta.#	Latitude	Longitude	Date (m/d/yr)	Salinity (PSU)	Temp. (°C)	Cells ml ⁻¹
(3) Atl. Oc. off Cape May Point	JC99	38 55 48.9	74 57 33.1	8-23-95			0
"	22	"	33	7-30-98		21.7	118
"	"	"	"	6-16-99	33.0	19.6	4682
(5) Atl. Oc. off Avalon	JC89	39 05 30.8	74 43 2.3	7-30-98	32.0	23.0	44
(12) Atl. Oc. off Peck Beach	JC83	39 14 4.9	74 37 21.6	8-12-98		24.6	80
(13) "	JC85A	39 14 3.4	74 35 37.5	5-31-00	31.5	14.8	143
(17) Atl. Oc. off Ventnor City	JC77A	39 19 43	74 28 37.5	8-13-98			103
"	"	"	"	8-27-98			36
(19) Atl. Oc. off Atlantic City	JC75	39 21 7.6	74 26 13.2	7-7-99		19.5	214
(35) Atl. Oc off Ship Bottom	JC54B	39 38 0.42	74 08 52.5	5-31-00	27.5	14.9	86
(39) Atl. Oc. off Barnegat	JC61	39 45 26.8	74 05 37	7-7-99	32.0	24.4	2421
(45) Atl. Oc. off Seaside Heights	JC53	39 56 16.8	74 04 11.9	6-30-99	33.0		1076
(49) Atl. Oc. off Manasquan	JC35	40 06 9.6	74 01 53.9	5-21-97	29.0		65
"	"	"	33	6-5-97	28.9		0
"	"	"	33	6-18-97	29.0		253
"	"	"	33	7-17-97	30.7	23.4	100
"	"	"	"	7-30-97	29.7	~22	287
"	"	"	"	8-20-97	30.3	21.1	Р
"	"	"	33	8-27-97	31.5	22.5	0
"	"	"	"	7-30-98	31.5	17.3	287
"	"	"	"	8-12-98	29.5	23.3	258
"	"	66	"	8-27-98	28.7	22.9	264

Table 1 continued

(50) Atl. Oc. off Sea Girt (54) Atl. Oc. off Monmouth Bch.	JC24A JC11	40 07 48.4 40 19 55.1	74 01 4.5 73 58 17.9	5-31-00 5-21-97	27.5 29.5	14.2	393 0
"	"	"	"	6-5-97	28.3		187
u	"	"	"	6-18-97	28.5		294
"	"	"	33	7-17-97	29.0	24.2	0
"	"	"	"	8-27-97	31.3	~23	0
"	"	"	"	6-18-98	28.4	17.7	294
"	"	"	"	7-15-98	31.0	18.1	0
"	"	"	"	7-30-98	30.0	21.2	220
"	"	"	"	8-12-98	29.5	23.7	31
"	"	"	"	8-27-98	27.5	23.2	0
u	33	"	"	5-31-00	26.0	14.1	73

Table 2. *A. anophagefferens* incidence at Delaware Bay (DB) sites, intracoastal waterway sites south of Little Egg Harbor, and sites in the Hudson-Raritan estuary and some contiguous rivers. "P" indicates present but not detected during enumeration. GB = Great Bay; SR = Shrewsbury River; NR = Navesink River; SHB = Sandy Hook Bay; RB = Raritan Bay. Temperature data indicated to be approximate (~) were provided by Monmouth County NJ Dept. of Health for sites in the general area and within two days of sampling for *A. anophagefferens*.

(Site. #)/Location	EPA Sta. #	Latitude	Longitude (m/d/yr)	Date	Salinity (PSU)	Temp. (°C)	Cells ml ⁻¹
(1) DB off Pierces Point	DB1	39 04 58.8	74 54 47.4	8-23-95			0
u u	"	"	"	6-18-97	24.0		1634
"	"	"	"	7-15-98	27.5	25.6	0
"	"	"	"	7-30-98	27.9	24.8	290
"	"	"	"	8-12-98	26.2	26.0	129
"	"	"	"	5-31-00	20.0	17.1	651
"	"	"	"	6-22-00	20.0	25.6	1421
(2) DB off Cape May Pt.	DB3	38 55 48.4	74 59 22.6	5-31-00	30.0	15.5	1654
(_)	"	"		6-22-00	32.0	21.6	2870
(4) Del. Bay Canal		38 58 04.2	74 57 45.0	9-30-98	29.0	21.9	0
"	"	"		6-14-99	33.0	20.4	226
"	"	"		5-31-00	32.0	15.5	1654
(5) Wildwood Crest		38 59 23.4	74 49 59.7	7-7-98	31.5	26.3	0
"		"	"	9-30-98	33.0	21.6	0
"		"	"	6-14-99	34.0	21.5	161
ű		"	"	5-31-00	32.5	15.4	164
(6) Stone Harbor		39 03 29.0	74 45 57.5	7-7-98	31.5	27.4	P
"		"	"	9-30-98	33.0	21.2	P
"		"	"	6-14-99	33.5	22.4	226
"		"	"	5-31-00	32.0	15.5	129

(8) Avalon		39 06 35.0	74 44 30.0	7-7-98	31.5	25.6	0
(9) DB Reeds Beach		39 07 38.4	74 53 24.0	6-14-99	22.5	24.0	460
"		"	"	5-31-00	18.5	16.0	89
(10) Sea Isle City		39 09 25.3	74 42 01.4	7-7-98	32.0	26.5	0
"		"	"	9-30-98	32.8	22.0	0
"		"	"	6-14-99	34.0	22.5	1679
"		"	"	5-31-00	32.5	16.0	129
(12) Corson's Inlet		39 12 55.0	74 38 50.0	7-7-98	32.0	24.1	0
(14) Ocean City		39 15 13.6	74 37 42.7	7-7-98	29.5	26.0	P
"		"	"	9-30-98	33.0	21.6	0
"		"	"	6-14-99	33.0	23.4	2970
"		"	"	5-31-00	28.5	16.0	114
(15) Great Egg Inlet (GEI)	GE1	39 17 25.2	74 34 25.2	8-23-95			681
()	"	"	"	7-15-98	31.3	22.0	106
"	"	"	"	7-30-98	32.1	20.6	339
"	"	"	"	8-13-98	30.9	24.6	89
"	"	"	"	6-16-99	32.5	20.1	2583
"	"	"	"	6-14-00	30	22.9	258
"	"	"	"	6-28-00	28.5	-	807
(16) GEI Broad Thorofare		39 18 48.4	74 33 41.4	9-30-98	31.0	21.5	0
"		"	"	6-14-99	33.0	22.6	646
"		"	"	5-31-00		18.0	64
"		"	"	6-22-00	32.5	23.7	2098
(18) Margate		39 21 12.7	74 32 20.6	7-7-98	30.5	25.6	0
(-) - 3		"	"	9-30-98	33.0	21.4	0
"		"	"	6-14-99	34.0	23.5	936
"		"	"	5-31-00	31.5	17.0	185
(20) Clam Creek (Atl. City)		39 22 38.8	74 25 35	7-7-98	31.5	22.5	0
(21) Beach Thorofare (Atl. City	()	39 22 38.8	74 27 10	6-14-99	33.5	22.5	25,089
(22) Newfound Thorofare (Atl.	,	39 23 9	74 27 55.5	7-7-98	31.0	25.6	0
"	.,	"	"	9-30-98	33.0	21.9	0
(23) Pleasantville		39 23 00.1	74 31 05.4	7-7-98	30.0	28.3	P
"		"	"	9-30-98	32.2	21.4	0

(24) Obes Thorofare, Brigantine	;	39 25 23.9	74 22 02.0	7-7-98	30.5	24.0	Р
"		"	"	9-30-98	33.0	21.3	93
"		"	"	6-14-99	33.0	22.4	2.81KK
"		33	"	5-31-00	30.5	15.5	377
(25) Perch Cove		39 27 22	74 26 00	6-22-99			2.1KK
(26) Reed Bay		39 27 30	74 26 00	6-22-99			2.01KK
(27) Oyster Creek (GB)		39 30 20	74 24 45	9-30-98	29.5	21.4	0
"		"	"	6-22-99			1.74KK
"		33	"	5-31-00		15.9	839
"		33	"	6-14-00	32.5	21.9	1032
"		23	"	6-22-00	31	23.5	409
"		"	"	6-28-00	32		484
"		"	"	7-5-00	31	25.8	258
"		33	"	7-26-00	28.5	25.6	253
"		"	"	8-2-00	29	26.3	220
"		"	"	8-9-00	29	28.3	256
"		"	"	8-16-00	29.5	23.2	292
(51) Shark River at Belmar		40 10 45.9	74 1 50.2	7-14-98	29.5	19.0	Р
(52) Pleasure Bay (SR)		40 18 45.8	74 00 12	7-9-98	20.0	26.0	0
(53) Parker Creek (SR)		40 19 30.1	74 01 17	7-9-98	19.5	25.5	0
(55) Monmouth Beach (SR)		40 20 10.3	73 58 50.4	7-9-98	22.0	24.0	Р
(56) Little Silver Creek (SR)		40 20 14	74 01 50.2	7-9-98	22.5	26.0	0
(59) Red Bank (NR)		40 21 16.9	74 03 52.9	7-9-98	17.0	25.0	0
(57) Oyster Bay (SŔ)		40 21 33.8	73 58 56	7-9-98	21.5	25.5	0
(58) Sea Bright (SR)		40 21 53.9	73 58 30	7-9-98	22.0	23.0	0
(60) Oceanic (NR)		40 22 37.1	74 00 45.7	7-9-98	20.5	23.2	0
(61) Claypit Creek (NR)		40 23 37	74 01 20.4	7-9-98	19.0	23.0	0
(62) Highlands (SHB)		40 23 49.7	73 58 52.1	7-9-98	24.5	20.0	P
(63) Sandy Hook Bay (inner)	SH1	40 25 15.4	74 00 16.5	5-31-00	24.0	14.8	711
(64) Leonardo (SHB)		40 26 20.2	74 03 35.1	7-9-98	24.0	20.0	P
(65) Keyport (RB)		40 26 20.3	74 11 55.1	7-9-98	21.5	23.0	0
							-

Table 2 continued

(66) Sandy Hook Bay (mid)	RB15	40 26 42	74 00 48	8-23-95			136
"	"	"	"	5-21-97	24.5		39
"	"	"	"	6-4-97	24.4		85
"	"	"	"	6-18-97	25.5	22.0	170
"	"	**	"	7-2-97	27.4	22.7	27
"	"	"	"	7-17-97	26.7	26.1	28
"	"	"	"	7-30-97	23.8		0
"	"	"	"	8-20-97	27.3	~24	P
u	"	"	"	8-27-97	27.7	26.1	27
"	"	"	"	7-15-98	25.0	23.6	64
"	"	"	"	7-30-98	25.5	25.8	68
u	"	"	"	8-12-98	25.1	25.4	241
(69) Sandy Hook Bay (outer)	RB51A	40 26 48	74 04 24	5-21-97	21.2		19
"	"	"	"	6-4-97	24.6		25
ű	"	"	"	6-10-97	24.2		348
ű	"	"	"	7-2-97	25.5	22.9	62
u	"	"	"	7-30-97	24.7	22.9	20
"	"	"	"	8-20-97	26.9	~25	P
"	"	"	"	8-27-97	27.3	~23	P
u	"	"	"	7-15-98	25.5	22.4	196
"	"	"	"	7-30-98	26.5	24.3	101
u	"	"	"	8-12-98	23.3	25.3	116
u	"	"	"	8-27-98	24.3	25.5	66
(67) Horseshoe Cove (SHB)		40 26 50	73 59 55.2	7-9-98	24.0	23.0	0
(68) Keansburg (SHB)		40 26 55.1	74 07 8.5	7-9-98	23.0	22.0	0
(70) Cheesequake (RB)		40 27 45.2	74 15 30.4	7-9-98	21.5	22.2	0
(71) Raritan Bay (Outer)	RB1	40 28 30.4	74 10 38.5	5-31-00	21.5	15.8	246

(Site #)/Lo	ocation	EPA Sta. #	Latitude	Longitude	Date (m/d/yr)	Salinity (PSU)	Temp. (°C)	Cells ml ⁻¹
(72) Atl. C	Dc. off Rockaway	LIC02	40 33 40.2	73 52 39	6-19-01	33	20.5	194
• •	away Inlet, Beach Char		40 34 41	73 52 12	6-5-01	30	18.1	64
	"	"	"	"	6-11-01	30	17.2	64
	"	"	"	"	6-19-01	28.5	22.5	97
(74) Atl. C	Dc. off Short Beach	LIC12	40 34 46.2	73 33 35.4	6-19-01	33.5	20.6	1905
	Dc. off Long Beach	LIC09	40 34 57.6	73 38 8.4	6-19-01	32.5	21.1	1033
	Dc off Far Rockaway	LIC05	40 35 23.4	73 45 57.6	6-19-01	33	20.2	678
• •	aica Bay, Beach Ch.		40 35 28	73 49 03	6-11-01	30	19.1	97
、	"		"	33	6-19-01	28	23.7	205
(78) Jone	s Inlet		40 35 39	73 33 19	6-5-01	28-34.5	13.6	32
. ,	"		"	"	6-11-01	34	14.4	64
	"		"	"	6-19-01	33	21.2	323
(79) Reyn	olds Ch. off Lg. Mead. I	S.	40 35 45	73 35 34	6-5-01	28-34.5	18.1	64
	"		"	"	6-11-01	33	14.8	97
	"		"	"	6-19-01	30	23.0	161
(80)	" off Cinder Is.		40 35 45	73 36 41	6-11-01	34	16.1	32
· · ·	"		"	"	6-19-01	30	22.8	64
(81)	" off Est. Ch. Is.		40 35 48	73 37 48	6-11-01	33	17.9	97
. ,	33		"	"	6-19-01	30.5	22.5	194
(82) Slooj	p Channel		40 36 00	73 32 00	6-11-01	33	15.1	64
. , ,	"		"	"	6-19-01	31	22.6	355
(83) Zach	is Bay		40 36 05	73 29 20	6-5-01	28-34.5	16.2	0
. ,	"		"	"	6-11-01	34	18.4	64
	"		"	33	6-19-01	31	23.3	452

Table 3. *A. anophagefferens* incidence at Nassau County, NY, estuarine and coastal sites in June 2001. A range of salinities is given for some 6-5-01 samples because of salinity sample identification difficulty.

Table 3 continued

(84) Sth. Oyster Bay off West Is.	40 37 52	73 27 00	6-5-01	28-34.5	17.8	64
"	"	"	6-11-01	33.5	20.2	226
"	"	33	6-19-01	31	23.5	226
(85) Gt. Sth. Bay off Amityville	40 39 07	73 24 55	6-5-01	28-34.5	19.3	97
33	"	33	6-11-01	32.5	21.8	258
33	"	"	6-19-01	29	24.8	0

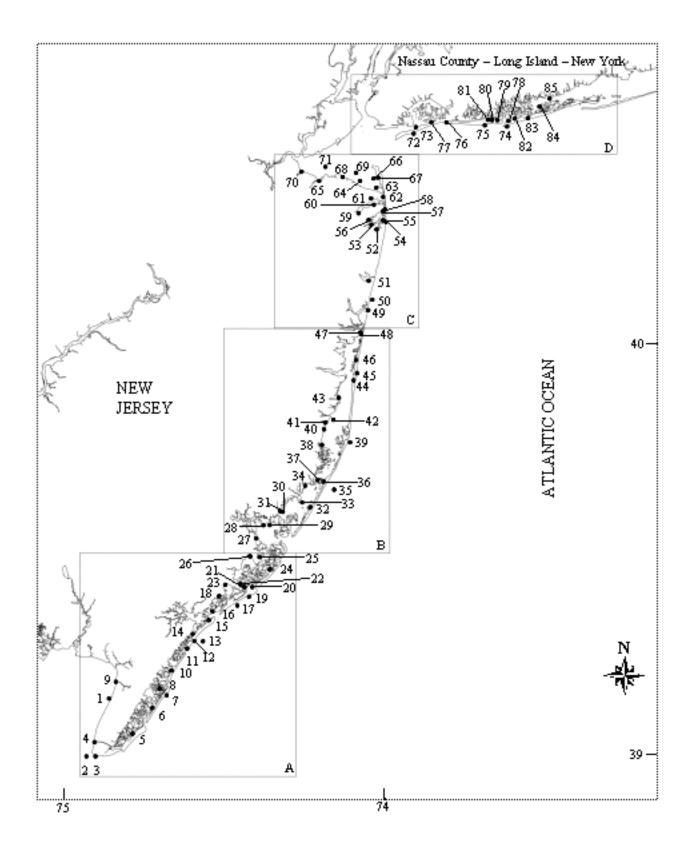
Figure 1. Map of western New York Bight showing locations of sampling sites; site numbers are the same as those in Tables 1-3. Numbers are assigned by latitude, from south to north.

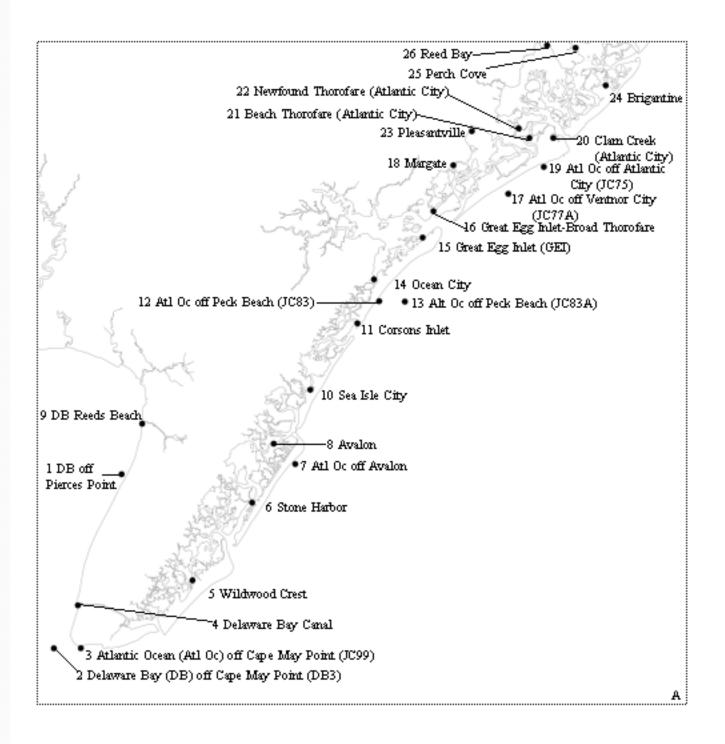
Figure 1A. Map of southern New Jersey coastal region, from Delaware Bay to the southern shore of Great Bay, sampling sites named.

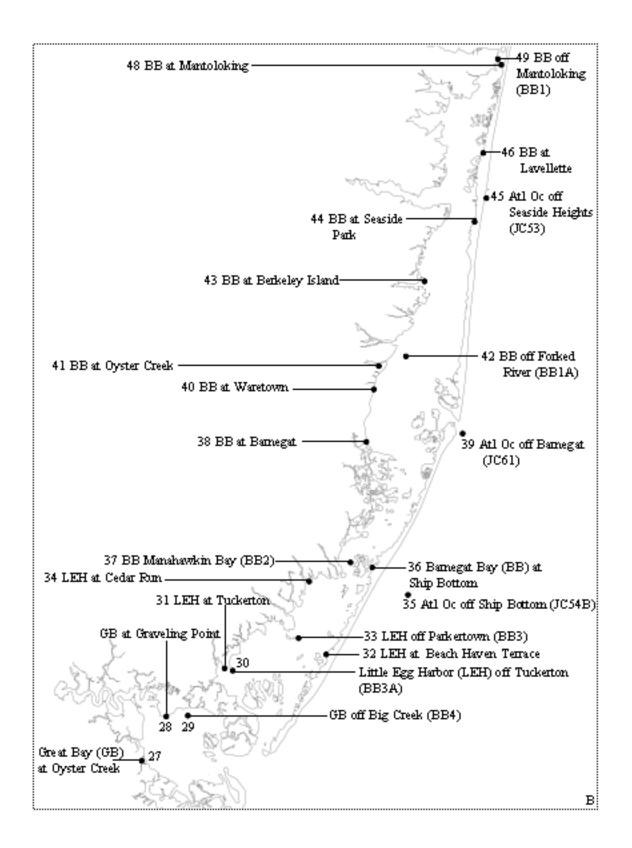
Figure 1B. Map of central New Jersey coastal region, south shore of Great Bay to Mantoloking, sampling sites named.

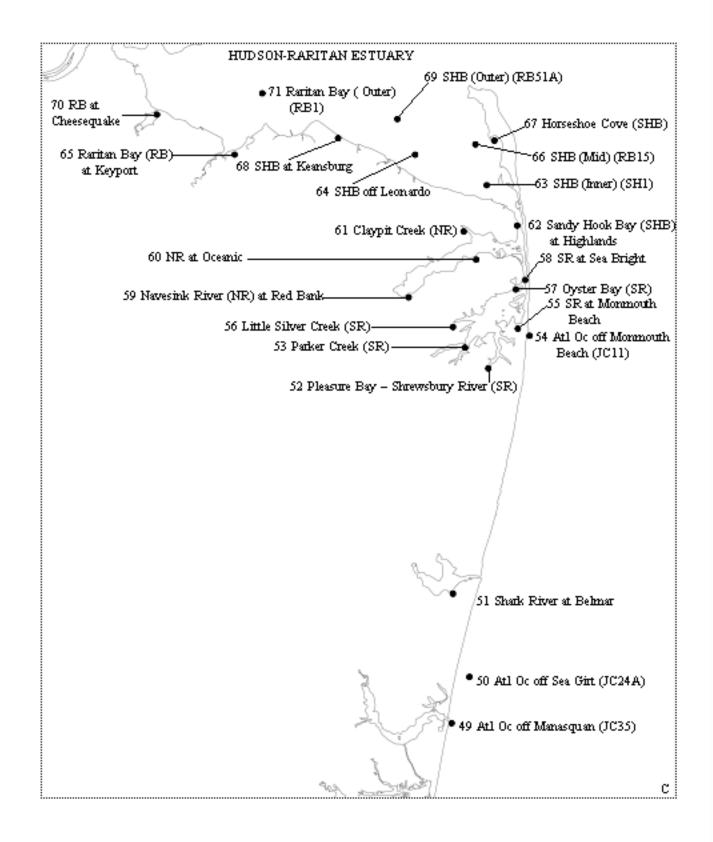
Figure 1C. Map of northern New Jersey coastal region, from Shark River to the Hudson-Raritan estuary, sampling sites named.

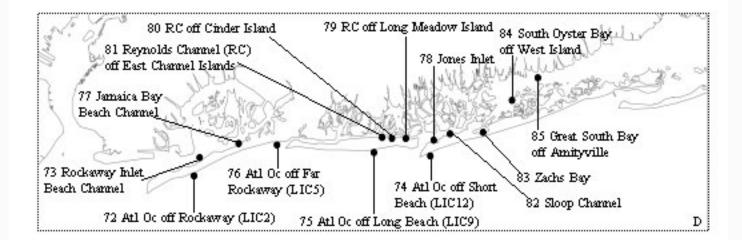
Figure 1D. Map of southern shore of western Long Island, NY, sampling sites named.











Clearance: All manuscripts submitted for issuance as CRDs must have cleared the NEFSC 's manuscript/abstract/ webpage review process. If any author is not a federal employee, he/she will be required to sign an "NEFSC Release-of-Copyright Form." If your manuscript includes material lifted from another work which has been copyrighted, then you will need to work with the NEFSC's Editorial Office to arrange for permission to use that material by securing release signatures on the "NEFSC Use-of-Copyrighted-Work Permission Form."

Organization: Manuscripts must have an abstract and table of contents, and — if applicable — lists of figures and tables. As much as possible, use traditional scientific manuscript organization for sections: "Introduction," "Study Area"/ "Experimental Apparatus," "Methods," "Results," "Discussion" and/or "Conclusions," "Acknowledgments," and "Literature/References Cited."

Style: The CRD series is obligated to conform with the style contained in the current edition of the *United States Government Printing Office Style Manual*. That style manual is silent on many aspects of scientific manuscripts. The CRD series relies more on the *CBE Style Manual*. Manuscripts should be prepared to conform with these style manuals.

The CRD series uses the American Fisheries Society's guides to names of fishes, mollusks, and decapod crustaceans, the Society for Marine Mammalogy's guide to names of marine mammals, the Biosciences Information Service's guide to serial title abbreviations, and the International Standardization Organization's guide to statistical terms.

For in-text citation, use the name-date system. A special effort should be made to ensure that all necessary bibliographic information is included in the list of cited works. Personal communications must include date, full name, and full mailing address of the contact.

Preparation: Type a clean/neat, single-spaced version of the document. The document must be paginated continuously from beginning to end and must have a "Table of Contents." Begin the preliminary pages of the document always the "Table of Contents" - with page "iii." Begin the body of the document - normally the "Introduction" with page "1," and continuously paginate all pages including tables, figures, appendices, and indices. You can insert blank pages as appropriate throughout the document, but account for them in your pagination (e.g., if your last figure ends on an odd-numbered/right-hand page such as "75," and if your next page is the first page of an appendix, then you would normally insert a blank page after the last figure, and paginate the first page of the appendix as "77" to make it begin on an odd-numbered/right-hand page also). Forward the final version to the Editorial Office as both a paper copy and electronically (*i.e.*, e-mail attachment, 3.5-inch floppy disk, high-density zip disk, or CD). For purposes of publishing the CRD series only, the use of Microsoft Word is preferable to the use of Corel WordPerfect.

Production and Distribution: The Editorial Office will develop the inside and outside front covers, the inside and outside back covers, and the title and bibliographic control pages (pages "i" and "ii") of the document, then combine those covers and preliminary pages with the text that you have supplied. The document will then be issued online.

Paper copies of the four covers and two preliminary pages will be sent to the sole/senior NEFSC author should he/she wish to prepare some paper copies of the overall document as well. The Editorial Office will only produce four paper copies (*i.e.*, three copies for the NEFSC's libraries and one copy for its own archives) of the overall document.

A number of organizations and individuals in the Northeast Region will be notified by e-mail of the availability of the online version of the document. The sole/senior NEFSC author of the document will receive a list of those so notified. Research Communications Unit Northeast Fisheries Science Center National Marine Fisheries Service, NOAA 166 Water St. Woods Hole, MA 02543-1026

Publications and Reports of the Northeast Fisheries Science Center

The mission of NOAA's National Marine Fisheries Service (NMFS) is "stewardship of living marine resources for the benefit of the nation through their science-based conservation and management and promotion of the health of their environment." As the research arm of the NMFS's Northeast Region, the Northeast Fisheries Science Center (NEFSC) supports the NMFS mission by "planning, developing, and managing multidisciplinary programs of basic and applied research to: 1) better understand the living marine resources (including marine mammals) of the Northwest Atlantic, and the environmental quality essential for their existence and continued productivity; and 2) describe and provide to management, industry, and the public, options for the utilization and conservation of living marine resources and maintenance of environmental quality which are consistent with national and regional goals and needs, and with international commitments." Results of NEFSC research are largely reported in primary scientific media (*e.g.*, anonymously-peer-reviewed scientific journals). However, to assist itself in providing data, information, and advice to its constituents, the NEFSC occasionally releases its results in its own media. Those media are in four categories:

NOAA Technical Memorandum NMFS-NE -- This series is issued irregularly. The series typically includes: data reports of long-term field or lab studies of important species or habitats; synthesis reports for important species or habitats; annual reports of overall assessment or monitoring programs; manuals describing program-wide surveying or experimental techniques; literature surveys of important species or habitat topics; proceedings and collected papers of scientific meetings; and indexed and/or annotated bibliographies. All issues receive internal scientific review and most issues receive technical and copy editing.

Northeast Fisheries Science Center Reference Document -- This series is issued irregularly. The series typically includes: data reports on field and lab studies; progress reports on experiments, monitoring, and assessments; background papers for, collected abstracts of, and/or summary reports of scientific meetings; and simple bibliographies. Issues receive internal scientific review, but no technical or copy editing.

Resource Survey Report (formerly *Fishermen's Report*) -- This information report is a quick-turnaround report on the distribution and relative abundance of selected living marine resources as derived from each of the NEFSC's periodic research vessel surveys of the Northeast's continental shelf. There is no scientific review, nor any technical or copy editing, of this report.

The Shark Tagger -- This newsletter is an annual summary of tagging and recapture data on large pelagic sharks as derived from the NMFS's Cooperative Shark Tagging Program; it also presents information on the biology (movement, growth, reproduction, etc.) of these sharks as subsequently derived from the tagging and recapture data. There is internal scientific review, but no technical or copy editing, of this newsletter.

OBTAINING A COPY: To obtain a copy of a *NOAA Technical Memorandum NMFS-NE* or a *Northeast Fisheries Science Center Reference Document*, or to subscribe to the *Resource Survey Report* or the *The Shark Tagger*, either contact the NEFSC Editorial Office (166 Water St., Woods Hole, MA 02543-1026; 508-495-2228) or consult the NEFSC webpage on "Reports and Publications" (*http://www.nefsc.noaa.gov/nefsc/publications/*).

ANY USE OF TRADE OR BRAND NAMES IN ANY NEFSC PUBLICATION OR REPORT DOES NOT IMPLY ENDORSEMENT.