North Atlantic Right Whale Sighting Survey (NARWSS) and Right Whale Sighting Advisory System (RWSAS) 2005 Results Summary

by Misty Niemeyer, Timothy V.N. Cole, Cynthia L. Christman, Peter Duley, Misty Nelson, and Brenda Rone

National Marine Fisheries Serv, Woods Hole Lab, 166 Water St, Woods Hole MA 02543-1026

U.S. DEPARTMENT OF COMMERCE

National Oceanic and Atmospheric Administration National Marine Fisheries Service Northeast Fisheries Science Center Woods Hole, Massachusetts

October 2007

Northeast Fisheries Science Center Reference Documents

This series is a secondary scientific series designed to assure the long-term documentation and to enable the timely transmission of research results by Center and/or non-Center researchers, where such results bear upon the research mission of the Center (see the outside back cover for the mission statement). These documents receive internal scientific review, and most receive copy editing. The National Marine Fisheries Service does not endorse any proprietary material, process, or product mentioned in these documents.

All documents issued in this series since April 2001, and several documents issued prior to that date, have been copublished in both paper and electronic versions. To access the electronic version of a document in this series, go to *http://www.nefsc.noaa.gov/nefsc/publications/*. The electronic version is available in PDF format to permit printing of a paper copy directly from the Internet. If you do not have Internet access, or if a desired document is one of the pre-April 2001 documents available only in the paper version, you can obtain a paper copy by contacting the senior Center author of the desired document. Refer to the title page of the document for the senior Center author's name and mailing address. If there is no Center author, or if there is corporate (*i.e.*, non-individualized) authorship, then contact the Center's Woods Hole Laboratory Library (166 Water St., Woods Hole, MA 02543-1026).

This volume is part of a larger document containing five separate results summaries for five separate years. There is no analysis across the years included in this volume. This is the first publication of the collected data; future reports will be published annually in separate volumes.

This document's publication history is as follows: manuscript submitted for review September 26, 2007; manuscript accepted through technical review September 30, 2007; manuscript accepted through policy review October 10, 2007; and final copy submitted for publication October 10, 2007. This document may be cited as:

Niemeyer M, Cole TVN, Christman CL, Duley P, Nelson M, Rone B. 2007. North Atlantic Right Whale Sighting Survey (NARWSS) and Right Whale Sighting Advisory System (RWSAS) 2005 results summary. US Dept Commer, *Northeast Fish Sci Cent Ref Doc*. 07-18d; 5 p. Available from: National Marine Fisheries Service, 166 Water Street, Woods Hole, MA 02543-1026.

Table of Contents (Volume D)

D. North Atlantic Rig	ght Whale Sighting Su	urvey (NARWSS) aı	nd Right Whale Sighting
Advisory Syste	em (RWSAS) 2005 Re	esults Summary	D-1

Tables

Table 1.	Summary of flight hours, flight types and number of rig	ht whales seen during 2005
	NARWSS flights	D-2
Table 2.	Total sightings reported to the RWSAS in 2005	D-4

Figures

Figure 1.	Completed track lines and right whale sighting locations for 2005 NARWSS fligh	ts,
	separated by seasonI	D-3
Figure 2.	Sightings reported to the RWSAS in 2005 by source, month and region I	D-4
Figure 3.	Map of sightings reported to the RWSAS in 2005 in the Northeast region and	
-	Canadian waters	D-5

D. North Atlantic Right Whale Sighting Survey (NARWSS) and Right Whale Sighting Advisory System (RWSAS) 2005 Results Summary

by Misty Niemeyer, Timothy V.N. Cole, Cynthia L. Christman, Peter Duley, and Misty Nelson

Overview – The North Atlantic Right Whale Sighting Survey (NARWSS) is a NOAA Fisheries program which locates and records the seasonal distribution of right whales off the northeastern United States. The Right Whale Sighting Advisory System (RWSAS) is designed to reduce collisions between ships and right whales by alerting mariners to the presence of the right whales via fax, email, the Internet, Broadcast Notice to Mariners (BNM), NOAA Weather Radio, and the Mandatory Ship Reporting system (MSR). These reports are obtained from a variety of sources including the NARWSS, whale watch vessels, Coast Guard, fishing vessels, commercial ships, and the general public. The results from both the NARWSS and the RWSAS programs in 2005 are summarized in the following tables and figures.

Table 1 – This table provides information on: (a) the total number of the NARWSS flight hours accomplished in each month during 2005; (b) the number of the NARWSS flights conducted in each month by survey type; and (c) the total number of right whales sighted on all the NARWSS flights during each month in 2005. There were four primary types of surveys flown: (1) broadscale; (2) focused surveys in the Great South Channel (GSC) Critical Habitat; (3) focused surveys over potential and realized Dynamic Area Management (DAM) closure zones; and (4) focused surveys in a designated Navy bombing range referred to as W-104B. Broadscale surveys were flown along systematic east-west track lines that covered all Federal waters west of the Hague Line from south of Long Island, New York, to Eastport, Maine. These surveys were flown to provide a synoptic view of the distribution of right whales off the northeastern Atlantic coast; a completed series indicates coverage of the entire area. Surveys focused in the GSC served the dual purpose of providing commercial shipping traffic with the current locations of right whale aggregations, and obtaining photographic data of individual right whales for use in vital rate models of the population. DAM confirmation flights included flights made to investigate reported sightings of right whale aggregations outside existing closures, as well as monitor the duration of residence of aggregations within established DAM zones. Focused surveys in W-104B were conducted by the NARWSS in cooperation with the Navy prior to scheduled bombing exercises to determine the presence or absence of marine mammals and sea turtles. Additional focused flights not categorized in the table were flights to relocate reported whale carcasses or to confirm reported right whale sightings in Nantucket Sound and New York Harbor.

Figure 1 – This figure shows, by season, all the NARWSS survey track lines and right whale sighting locations for 2005. Seasonal right whale closure areas in effect during each period are shown as bold lines. The duration for each closure area is as follows: Cape Cod Bay: Jan 1 - May 15; Great South Channel: April 1 - June 30; Seasonal Area Management (SAM) West: March 1 - April 30; Seasonal Area Management (SAM) East: May 1 - July 31.

Table 2 – This table lists the number of right whale sightings reported to the RWSAS in 2005, by reporting source, and indicates the number of unconfirmed and late reports by source.

Unconfirmed reports did not produce an alert. Reports of 1-2 right whales were not broadcast if the report was received more than one day after the sighting. Late reports of greater than 2 whales did generate an alert since it was likely the location would continue to be occupied by right whales. Often sightings were combined into a single alert. A total of 107 alerts were broadcast in 2005.

Figure 2a – This figure depicts the total number of right whale sightings reported to the RWSAS in 2005, by month and source, in the Northeast (i.e., from Maine through New York) and Canada region.

Figure 2b – This figure depicts the total number of right whale sightings reported to the RWSAS in 2005, by month and source, in the Mid-Atlantic region (i.e., from New Jersey through North Carolina).

Figure 3 – This figure illustrates the locations of all right whale sightings reported to the RWSAS in 2005 in the Northeast and Canada region (excluding unconfirmed reports). The number of whales reported in each sighting is indicated via graduated symbols for each reporting source. Shipping lanes, the Hague Line and the Cape Cod Bay and Great South Channel Critical Habitat areas are included for reference.

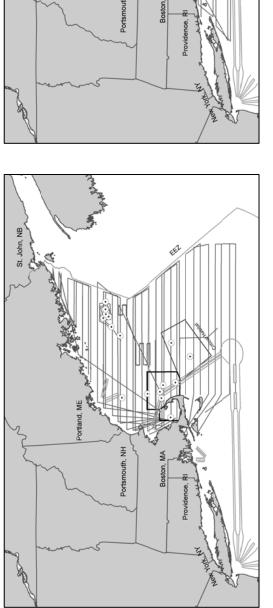
Month in 2005	Flight hours	Systematic broadscale flights *	Systematic broadscale series completed	Critical Habitat surveys	DAM surveys	Cashes Ledge (W-104B)	# Right whales sighted **
January	57	8	0	0	2	0	45
February	35	11	1	0	1	1	0
March	50	14	1	0	0	1	15
April	73	17	2	1	0	0	144
May	77	12	1	1	2	0	200
June	56	6	1	1	0	1	146
July	76	11	1	1	0	0	242
August	39	5	1	1	2	0	0
September	47	9	2	0	0	0	2
October	26	6	1	0	0	0	3
November	36	7	0	0	0	0	2
December	45	8	2	0	0	0	32
Totals	617	114	13	5	7	3	831

Table 1. Summary of flight hours, flight types and number of right whales seen during 2005 NARWSSflights

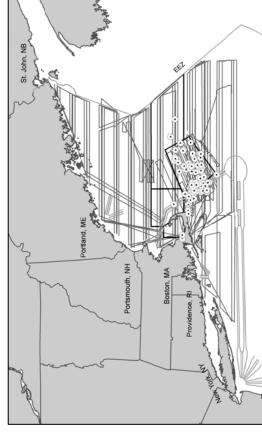
* Flights that included both systematic broadscale and management survey time were counted as broadscale flights.

** The number of right whales sighted is a tally of estimated group sizes, not the number of unique individuals identified from photographs.

Figure 1. Completed track lines and right whale sighting locations for 2005 NARWSS flights, separated by season. Thin lines represent track lines and bull's eyes represent right whale sighting locations.



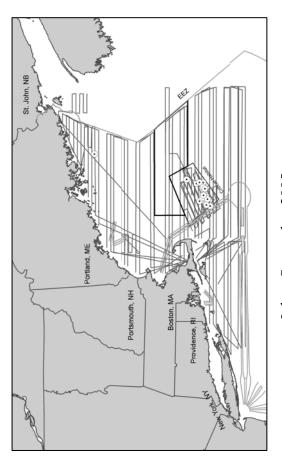






St. John,

SP2



Portsmouth, NH



EEL

July – September 2005

D-3

Source	# of Reports	Unconfirmed	Late*
Aerial Survey	67	0	0
Shipboard Survey	43	0	7
Opportunistic	49	4	7
Whale Watch	49	0	3
Coast Guard	12	0	3
Commercial Ship	3	1	1
Fishing Vessel	3	0	1
Totals	226	5	22

Table 2. Total sightings reported to the RWSAS in 2005

*Reports of 1-2 right whales were not broadcasted if the report was received more than one day after the sighting.

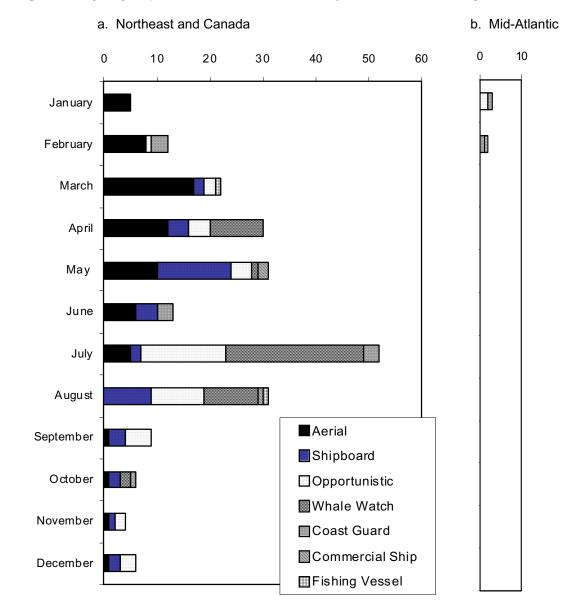
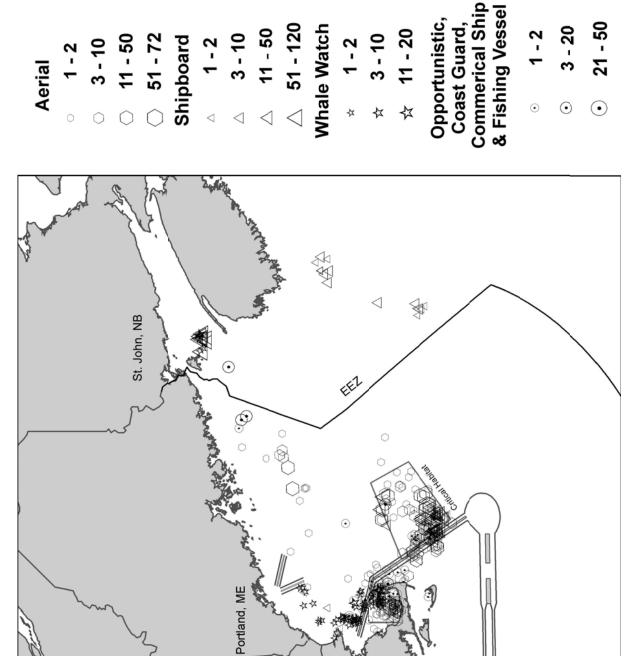




Figure 3. Map of sightings reported to the RWSAS in 2005 in the Northeast region and Canadian waters



Portsmouth, NH

Boston, MA

-0

YOTH. NY

 \odot

Providence, RI

D-5