

NOAA Technical Memorandum NMFS-NE-136

Essential Fish Habitat Source Document:

White Hake, *Urophycis tenuis*, Life History and Habitat Characteristics

U. S. DEPARTMENT OF COMMERCE National Oceanic and Atmospheric Administration National Marine Fisheries Service Northeast Region Northeast Fisheries Science Center Woods Hole, Massachusetts

September 1999

Recent Issues

- 105. **Review of American Lobster** (*Homarus americanus*) **Habitat Requirements and Responses to Contaminant Exposures.** By Renee Mercaldo-Allen and Catherine A. Kuropat. July 1994. v + 52 p., 29 tables. NTIS Access. No. PB96-115555.
- 106. Selected Living Resources, Habitat Conditions, and Human Perturbations of the Gulf of Maine: Environmental and Ecological Considerations for Fishery Management. By Richard W. Langton, John B. Pearce, and Jon A. Gibson, eds. August 1994. iv + 70 p., 2 figs., 6 tables. NTIS Access. No. PB95-270906.
- 107. Invertebrate Neoplasia: Initiation and Promotion Mechanisms -- Proceedings of an International Workshop, 23 June 1992, Washington, D.C. By A. Rosenfield, F.G. Kern, and B.J. Keller, comps. & eds. September 1994. v + 31 p., 8 figs., 3 tables. NTIS Access. No. PB96-164801.
- 108. **Status of Fishery Resources off the Northeastern United States for 1994.** By Conservation and Utilization Division, Northeast Fisheries Science Center. January 1995. iv + 140 p., 71 figs., 75 tables. NTIS Access. No. PB95-263414.
- 109. Proceedings of the Symposium on the Potential for Development of Aquaculture in Massachusetts: 15-17 February 1995, Chatham/Edgartown/Dartmouth, Massachusetts. By Carlos A. Castro and Scott J. Soares, comps. & eds. January 1996. v + 26 p., 1 fig., 2 tables. NTIS Access. No. PB97-103782.
- Length-Length and Length-Weight Relationships for 13 Shark Species from the Western North Atlantic. By Nancy E. Kohler, John G. Casey, Patricia A. Turner. May 1996. iv + 22 p., 4 figs., 15 tables. NTIS Access. No. PB97-135032.
- 111. Review and Evaluation of the 1994 Experimental Fishery in Closed Area II on Georges Bank. By Patricia A. Gerrior, Fredric M. Serchuk, Kathleen C. Mays, John F. Kenney, and Peter D. Colosi. October 1996. v + 52 p., 24 figs., 20 tables. NTIS Access. No. PB98-119159.
- 112. Data Description and Statistical Summary of the 1983-92 Cost-Earnings Data Base for Northeast U.S. Commercial Fishing Vessels: A Guide to Understanding and Use of the Data Base. By Amy B. Gautam and Andrew W. Kitts. December 1996. v + 21 p., 11 figs., 14 tables. NTIS Access. No. PB97-169320.
- 113. Individual Vessel Behavior in the Northeast Otter Trawl Fleet during 1982-92. By Barbara Pollard Rountree. August 1997. v + 50 p., 1 fig., 40 tables. NTIS Access. No. PB99-169997.
- 114. U.S. Atlantic and Gulf of Mexico Marine Mammal Stock Assessments -- 1996. By Gordon T. Waring, Debra L. Palka, Keith D. Mullin, James H.W. Hain, Larry J. Hansen, and Kathryn D. Bisack. October 1997. viii + 250 p., 42 figs., 47 tables. NTIS Access. No. PB98-112345.
- 115. Status of Fishery Resources off the Northeastern United States for 1998. By Stephen H. Clark, ed. September 1998. vi + 149 p., 70 figs., 80 tables. NTIS Access. No. PB99-129694.
- U.S. Atlantic Marine Mammal Stock Assessments -- 1998. By Gordon T. Waring, Debra L. Palka, Phillip J. Clapham, Steven Swartz, Marjorie C. Rossman, Timothy V.N. Cole, Kathryn D. Bisack, and Larry J. Hansen. February 1999. vii + 182 p., 16 figs., 56 tables. NTIS Access. No. PB99-134140.
- 117. Review of Distribution of the Long-finned Pilot Whale (*Globicephala melas*) in the North Atlantic and Mediterranean. By Alan A. Abend and Tim D. Smith. April 1999. vi + 22 p., 14 figs., 3 tables. NTIS Access. No. PB99-165029.
- 118. **Tautog** (*Tautoga onitis*) Life History and Habitat Requirements. By Frank W. Steimle and Patricia A. Shaheen. May 1999. vi + 23 p., 1 fig., 1 table. NTIS Access. No. PB99-165011.
- 119. Data Needs for Economic Analysis of Fishery Management Regulations. By Andrew W. Kitts and Scott R. Steinback. August 1999. iv + 48 p., 10 figs., 22 tables. NTIS Access. No. PB99-171456.
- 120. Marine Mammal Research Program of the Northeast Fisheries Science Center during 1990-95. By Janeen M. Quintal and Tim D. Smith. September 1999. v + 28 p., 4 tables, 4 app. NTIS Access. No. PB2000-100809.



NOAA Technical Memorandum NMFS-NE-136

This series represents a secondary level of scientific publishing. All issues employ thorough internal scientific review; some issues employ external scientific review. Reviews are -- by design -- transparent collegial reviews, not anonymous peer reviews. All issues may be cited in formal scientific communications.

Essential Fish Habitat Source Document:

White Hake, *Urophycis tenuis*, Life History and Habitat Characteristics

Sukwoo Chang, Wallace W. Morse, and Peter L. Berrien,

National Marine Fisheries Serv., James J. Howard Marine Sciences Lab., 74 Magruder Rd., Highlands, NJ 07732

U. S. DEPARTMENT OF COMMERCE William Daley, Secretary National Oceanic and Atmospheric Administration D. James Baker, Administrator National Marine Fisheries Service Penelope D. Dalton, Assistant Administrator for Fisheries Northeast Region Northeast Fisheries Science Center Woods Hole, Massachusetts

September 1999

Editorial Notes on Issues 122-152 in the NOAA Technical Memorandum NMFS-NE Series

Editorial Production

For Issues 122-152, staff of the Northeast Fisheries Science Center's (NEFSC's) Ecosystems Processes Division have largely assumed the role of staff of the NEFSC's Editorial Office for technical and copy editing, type composition, and page layout. Other than the four covers (inside and outside, front and back) and first two preliminary pages, all preprinting editorial production has been performed by, and all credit for such production rightfully belongs to, the authors and acknowledgees of each issue, as well as those noted below in "Special Acknowledgments."

Special Acknowledgments

David B. Packer, Sara J. Griesbach, and Luca M. Cargnelli coordinated virtually all aspects of the preprinting editorial production, as well as performed virtually all technical and copy editing, type composition, and page layout, of Issues 122-152. Rande R. Cross, Claire L. Steimle, and Judy D. Berrien conducted the literature searching, citation checking, and bibliographic styling for Issues 122-152. Joseph J. Vitaliano produced all of the food habits figures in Issues 122-152.

Internet Availability

Issues 122-152 are being copublished, *i.e.*, both as paper copies and as web postings. All web postings are, or will soon be, available at: *www.nefsc.nmfs.gov/nefsc/habitat/efh*. Also, all web postings will be in "PDF" format.

Information Updating

By federal regulation, all information specific to Issues 122-152 must be updated at least every five years. All official updates will appear in the web postings. Paper copies will be reissued only when and if new information associated with Issues 122-152 is significant enough to warrant a reprinting of a given issue. All updated and/or reprinted issues will retain the original issue number, but bear a "Revised (Month Year)" label.

Species Names

The NMFS Northeast Region's policy on the use of species names in all technical communications is generally to follow the American Fisheries Society's lists of scientific and common names for fishes (*i.e.*, Robins*et al.* 1991^a), mollusks (*i.e.*, Turgeon *et al.* 1998^b), and decapod crustaceans (*i.e.*, Williams *et al.* 1989^c), and to follow the Society for Marine Mammalogy's guidance on scientific and common names for marine mammals (*i.e.*, Rice 1998^d). Exceptions to this policy occur when there are subsequent compelling revisions in the classifications of species, resulting in changes in the names of species (*e.g.*, Cooper and Chapleau 1998^e).

^aRobins, C.R. (chair); Bailey, R.M.; Bond, C.E.; Brooker, J.R.; Lachner, E.A.; Lea, R.N.; Scott, W.B. 1991. Common and scientific names of fishes from the United States and Canada. 5th ed. *Amer. Fish. Soc. Spec. Publ.* 20; 183 p.

^bTurgeon, D.D. (chair); Quinn, J.F., Jr.; Bogan, A.E.; Coan, E.V.; Hochberg, F.G.; Lyons, W.G.; Mikkelsen, P.M.; Neves, R.J.; Roper, C.F.E.; Rosenberg, G.; Roth, B.; Scheltema, A.; Thompson, F.G.; Vecchione, M.; Williams, J.D. 1998. Common and scientific names of aquatic invertebrates from the United States and Canada: mollusks. 2nd ed. *Amer. Fish. Soc. Spec. Publ.* 26; 526 p.

^cWilliams, A.B. (chair); Abele, L.G.; Felder, D.L.; Hobbs, H.H., Jr.; Manning, R.B.; McLaughlin, P.A.; Pérez Farfante, I. 1989. Common and scientific names of aquatic invertebrates from the United States and Canada: decapod crustaceans. *Amer. Fish. Soc. Spec. Publ.* 17; 77 p.

dRice, D.W. 1998. Marine mammals of the world: systematics and distribution. Soc. Mar. Mammal. Spec. Publ. 4; 231 p.

^eCooper, J.A.; Chapleau, F. 1998. Monophyly and interrelationships of the family Pleuronectidae (Pleuronectiformes), with a revised classification. *Fish. Bull. (U.S.)* 96:686-726.

One of the greatest long-term threats to the viability of commercial and recreational fisheries is the continuing loss of marine, estuarine, and other aquatic habitats.

> Magnuson-Stevens Fishery Conservation and Management Act (October 11, 1996)

The long-term viability of living marine resources depends on protection of their habitat.

NMFS Strategic Plan for Fisheries Research (February 1998)

The Magnuson-Stevens Fishery Conservation and Management Act (MSFCMA), which was reauthorized and amended by the Sustainable Fisheries Act (1996), requires the eight regional fishery management councils to describe and identify essential fish habitat (EFH) in their respective regions, to specify actions to conserve and enhance that EFH, and to minimize the adverse effects of fishing on EFH. Congress defined EFH as "those waters and substrate necessary to fish for spawning, breeding, feeding or growth to maturity." The MSFCMA requires NMFS to assist the regional fishery management councils in the implementation of EFH in their respective fishery management plans.

NMFS has taken a broad view of habitat as the area used by fish throughout their life cycle. Fish use habitat for spawning, feeding, nursery, migration, and shelter, but most habitats provide only a subset of these functions. Fish may change habitats with changes in life history stage, seasonal and geographic distributions, abundance, and interactions with other species. The type of habitat, as well as its attributes and functions, are important for sustaining the production of managed species.

The Northeast Fisheries Science Center compiled the available information on the distribution, abundance, and habitat requirements for each of the species managed by the New England and Mid-Atlantic Fishery Management Councils. That information is presented in this series of 30 EFH species reports (plus one consolidated methods report). The EFH species reports comprise a survey of the important literature as well as original analyses of fishery-

JAMES J. HOWARD MARINE SCIENCES LABORATORY HIGHLANDS, NEW JERSEY SEPTEMBER 1999 independent data sets from NMFS and several coastal states. The species reports are also the source for the current EFH designations by the New England and Mid-Atlantic Fishery Management Councils, and have understandably begun to be referred to as the "EFH source documents."

NMFS provided guidance to the regional fishery management councils for identifying and describing EFH of their managed species. Consistent with this guidance, the species reports present information on current and historic stock sizes, geographic range, and the period and location of major life history stages. The habitats of managed species are described by the physical, chemical, and biological components of the ecosystem where the species occur. Information on the habitat requirements is provided for each life history stage, and it includes, where available, habitat and environmental variables that control or limit distribution, abundance, growth, reproduction, mortality, and productivity.

Identifying and describing EFH are the first steps in the process of protecting, conserving, and enhancing essential habitats of the managed species. Ultimately, NMFS, the regional fishery management councils, fishing participants, Federal and state agencies, and other organizations will have to cooperate to achieve the habitat goals established by the MSFCMA.

A historical note: the EFH species reports effectively recommence a series of reports published by the NMFS Sandy Hook (New Jersey) Laboratory (now formally known as the James J. Howard Marine Sciences Laboratory) from 1977 to 1982. These reports, which were formally labeled as *Sandy Hook Laboratory Technical Series Reports*, but informally known as "Sandy Hook Bluebooks," summarized biological and fisheries data for 18 economically important species. The fact that the bluebooks continue to be used two decades after their publication persuaded us to make their successors – the 30 EFH source documents – available to the public through publication in the *NOAA Technical Memorandum NMFS-NE* series.

JEFFREY N. CROSS, CHIEF ECOSYSTEMS PROCESSES DIVISION NORTHEAST FISHERIES SCIENCE CENTER

Contents

Tables

Table 1. Summary of life history and habitat parameters for white hake, Urophycis tenuis		.7
--	--	----

Figures

Figure 1.	The white hake, Urophycis tenuis (from Goode 1884)
Figure 2.	Abundance (percent occurrence) of the major prey items of white hake collected during NEFSC bottom trawl surveys9
Figure 3.	Abundance of hake eggs relative to water temperature and depth from NEFSC MARMAP ichthyoplankton surveys10
Figure 4.	Abundance of hake larvae relative to water temperature and depth from NEFSC MARMAP ichthyoplankton surveys11
Figure 5.	Abundance of juvenile and adult white hake relative to bottom temperature and depth based on NEFSC trawl surveys12
Figure 6.	Abundance of juvenile and adult white hake relative to bottom temperature and depth based on Massachusetts surveys13
Figure 7.	Distribution of juvenile white hake collected during NEFSC bottom trawl surveys14
Figure 8.	Distribution of adult white hake collected during NEFSC bottom trawl surveys
Figure 9.	Distribution and abundance of white hake from Newfoundland to Cape Hatteras during 1975-199416
Figure 10.	Distribution of hake (Urophycis and Physcis spp.) eggs collected during NEFSC MARMAP ichthyoplankton surveys17
Figure 11.	Distribution of white hake and Urophycis spp. larvae collected during NEFSC MARMAP ichthyoplankton surveys21
Figure 12.	Distribution of juvenile and adult white hake in Massachusetts coastal waters during Massachusetts trawl surveys
Figure 13.	Commercial landings and survey indices for white hake in the Gulf of Maine-Georges Bank region23

INTRODUCTION

The white hake, *Urophycis tenuis* (Figure 1), is an eurythemal and eurybathic fish that inhabits the continental shelf and slope; juveniles occur in estuaries and nearshore waters. White hake are caught incidentally and by directed operations for demersal species in mixed groundfish fisheries. White hake is managed by the New England Fishery Management Council (NEFMC) under the Multispecies Fishery Management Plan (NEFMC 1993). This report is a source document for designation of Essential Fish Habitat in the Multispecies Fishery Management Plan.

LIFE HISTORY

White hake occur from the Gulf of St. Lawrence to the Middle Atlantic Bight and from estuaries across the continental shelf to the submarine canyons along the upper continental slope and the deep, muddy basins in the Gulf of Maine (Bigelow and Schroeder 1953; Musick 1974; Beacham and Nepszy 1980; Markle *et al.* 1982; Cooper *et al.* 1987; Scott and Scott 1988). The eggs, larvae, and early juveniles are pelagic; older juveniles and adults are demersal (Fahay and Able 1989).

EGGS

The eggs are buoyant and 0.7-0.8 mm in diameter with a 0.04-0.12 mm perivitelline space and a 0.19-0.28 mm oil globule (Markle and Frost 1985). A key to the eggs is given in Markle and Frost (1985).

LARVAE

It is difficult to distinguish the larvae of white hake (4-16 mm) from the larvae of red hake (*Urophycis chuss*) and longfin hake [*Phycis* (= *Urophycis*) *chesteri*]. These species can be identified by differences in caudal fin ray and epibranchial gillraker counts, body depth, and pigmentation. A key to larvae is provided by Methven (1985).

JUVENILES

Estimates of larval and pelagic juvenile growth rates range from 10-22 to 35 mm per month (Markle *et al.* 1982; Fahay and Able 1989). Based on otolith analyses, juveniles (40-80 mm TL) on Georges Bank grew 0.71 mm per day in June 1986; and juveniles (40-190 mm TL) from coastal New England grew 0.99 mm per day in 1982 (Lang *et al.* 1996). Pelagic juveniles become demersal at 50-60 mm TL (Markle *et al.* 1982) or > 64 mm SL (Fahay and Able 1989). The pelagic juvenile stage lasts about two months (Lang *et al.* 1996).

Demersal juveniles have been reported from the Bay of Fundy (4-16 cm TL) from June to October (Markle *et al.* 1982), in Passamaquoddy Bay and lower Bay of Fundy (< 15 cm TL) in July-August (MacDonald *et al.* 1984), in the Damariscotta River in May (mean 57 mm TL) and July (94 mm TL; Fahay and Able 1989), in Nauset Marsh (Massachusetts) in June (56-107 mm TL) and October (191-295 mm TL) (Fahay and Able 1989), and in Little Egg Inlet (New Jersey) in June-July (5-10 cm TL) and November-December (30-32 cm TL) (Thomas and Milstein 1973).

ADULTS

White hake attain a maximum length of 135 cm and weigh up to 22 kg; females are larger than males (Hunt 1982; Markle *et al.* 1982). Ages of 20+ years have been documented (Langton *et al.* 1994). Other age-growth studies of white hake were done by Beacham and Nepszy (1980), Hunt (1982), Clay and Clay (1991), and Lang *et al.* (1996).

REPRODUCTION

The northern stock of white hake spawns in late summer (August-September) in the southern Gulf of St. Lawrence and on the Scotian Shelf (Markle *et al.* 1982). The timing and extent of spawning in the Georges Bank-Middle Atlantic Bight stock has not been clearly determined. Based on the distribution and abundance of pelagic juveniles, as well as circulation patterns throughout the region, Fahay and Able (1989) suggested that the southern stock spawns in early spring (April-May) in deep waters along the continental slope, primarily off southern Georges Bank and the Middle Atlantic Bight (Lang *et al.* 1996). The spawning contribution of the Gulf of Maine population is negligible (Fahay and Able 1989).

Mean lengths at sexual maturity of white hake in the Gulf of St. Lawrence were 40 cm for males and 43 cm for females (Beacham and Nepszy 1980). For the Georges Bank-Middle Atlantic Bight stock, the median age at sexual maturity (L_{50}) is 1.5 years when females are 35 cm TL and males are 32 cm TL (O'Brien *et al.* 1993). Growth of white hake is sexually dimorphic; females grow larger and live longer than males (Bigelow and Schroeder 1953).

FOOD HABITS

Demersal juveniles feed primarily on polychaetes, shrimps, and other crustaceans (Bowman 1981), but adults feed on fish, including juveniles of their own species (Langton *et al.* 1994) and shrimps and other crustaceans (Figure 2).

PREDATION

Data from seabird feeding studies off the coast of Maine indicate that Atlantic puffin and Arctic tern prey on pelagic juveniles that occur at the surface during the day in June-July (Fahay and Able 1989). Smaller juveniles are eaten by adults of their own and other species.

MIGRATION

Small juveniles occur near the edge of the continental shelf while the largest juveniles (> 60 mm TL) occur near the coast, suggesting an inshore migration (Fahay and Able 1989; Comyns and Grant 1993). In the Gulf of Maine, white hake of all ages tend to migrate inshore or shoalward in warmer months and disperse into deeper waters in colder months (Figures 7, 8; Musick 1974; MacDonald *et al.* 1984; Chang 1990; Langton *et al.* 1994).

STOCK STRUCTURE

White hake are thought to exist as two stocks: Georges Bank-Middle Atlantic Bight and Gulf of St. Lawrence-Scotian Shelf, with mixing in the Gulf of Maine (Musick 1974; Fahay and Able 1989). The stocks are not clearly separable in commercial landings (Sosebee *et al.* 1998).

HABITAT CHARACTERISTICS

Information on the habitat characteristics and life history of all life stages of white hake is summarized in Table 1. The methods used to collect the fisheryindependent survey data for this characterization are summarized in Reid *et al.* (1999).

EGGS

Eggs remain near the surface; hatching occurs in 3-7 days at typical spawning temperatures and new larvae (2 mm TL) are difficult to distinguish from red hake and spotted hake (Fahay 1983; Able and Fahay 1998). Eggs of white hake could not be separated from eggs of the other hakes in the Northeast Fisheries Science Center (NEFSC) Marine Resources Monitoring, Assessment and Prediction (MARMAP) ichthyoplankton surveys (1978-1987). *Urophycis-Phycis* spp. eggs were collected across the continental shelf, on Georges Bank and, to a lesser

degree, in the Gulf of Maine. *Urophycis-Phycis* spp. eggs were collected from 4-25°C; most eggs were collected between 7-20°C in water depths of 10-250 m (Figure 3; Berrien and Sibunka 1999).

LARVAE

Small white hake larvae have been collected in early summer in a Gulf Stream warm core ring seaward of southern Scotian Shelf and southeast of Georges Bank (Wroblewski and Cheney 1984; Methven 1985). Recent studies reported small larvae (< 5.0 mm TL) in slope waters off the Middle Atlantic Bight during May 1993 providing evidence of spawning offshore (Able and Fahay 1998). The possibility that white hake spawn in nearshore waters, and that the eggs and larvae escape detection by ichthyoplankton surveys on the shelf, seems remote (Fahay and Able 1989).

Most of the hake larvae collected during NEFSC MARMAP ichthyoplankton surveys were identified as *Urophycis* spp. (96%); the remaining larvae were identified as red hake (3%) and spotted hake (1%). *Urophycis* spp. larvae were collected from 8-23°C; most larvae were collected at 10-18°C over water depths from 10-150 m, with some deeper occurrences (Figure 4).

JUVENILES

Most pelagic juveniles that were spawned offshore cross the shelf and enter Canadian and New England-Middle Atlantic estuarine nursery areas. Some juveniles may descend to as yet unknown habitats on the shelf (Thomas and Milstein 1973; Markle *et al.* 1982; Fahay and Able 1989).

Larger demersal juveniles were collected offshore at a wide range of temperatures (4-19°C) and depths (5-325 m), but were most abundant at 4-9°C in spring and 7-16°C in autumn at depths < 225 m (Figure 5). Smaller juveniles (< 20 cm TL) collected in the Massachusetts inshore trawl surveys were most abundant at of 4-14°C in spring and 8-19°C in autumn at depths < 75 m (Figure 6).

Eelgrass is an important habitat for demersal juveniles (Bigelow and Schroeder 1953; Fahay and Able 1989; Heck *et al.* 1989). Younger fish are spatially segregated from older year classes by occupying shallow areas, but they are not tied to eelgrass, other vegetation, or structured habitats (Markle *et al.* 1982; Able and Fahay 1998). In nearshore habitats of southwest Nova Scotia, demersal juveniles collected in an otter trawl survey were associated with warmer, less saline, more turbid water and finer grained substrates (Horne and Campana 1989).

ADULTS

Adult white hake are demersal and prefer fine grained, muddy substrates (MacDonald et al. 1984; Scott 1982). During the NEFSC bottom trawl surveys, adults were caught at temperatures from 6-11°C in spring and autumn, and were most abundant at depths of 50-325 m in spring and of 50-275 m in autumn (Figure 5). During the Massachusetts inshore trawl surveys, adults were caught at temperatures from about 5-14°C in spring and autumn (Figure 6). In the spring, they were most abundant at depths of around 15-30 m, with a range of 5-80 m. In the autumn, they were most abundant at depths of around 35-75 m, with a range of 15-80 m (Figure 6). In Passamaquoddy Bay, white hake were caught at salinities of 29.5-32.5 ppt (MacDonald et al. 1984). The depth distribution of adults in the Gulf of Maine varies with age and season; they tend to move inshore in summer-autumn and disperse to the deeper basins in winter-spring (Figure 8).

Using data from the NEFSC bottom trawl surveys, Colvocoresses and Musick (1984) found that white hake commonly occur with two upper slope species, offshore hake (*Merluccius albidus*) and blackbelly rosefish (*Helicolenus dactylopterus*), during spring. In the fall, white hake are more widely distributed across the outer shelf and are associated with goosefish (*Lophius americanus*) and witch flounder (*Glyptocephalus cynoglossus*). Auster *et al.* (1995), using video transects taken from submersibles, observed white hake with blackbelly rosefish, Jonah crab (*Cancer borealis*), and various flounders (Pleuronectiformes) on the outer shelf off southern New England.

GEOGRAPHICAL DISTRIBUTION

White hake in the northwest Atlantic are distributed from the Gulf of St. Lawrence to Cape Hatteras (Figure 9). The areas of highest abundances are the Gulf of St. Lawrence, the southern edge of the Grand Bank, the Scotian Shelf, the Gulf of Maine, and Georges Bank.

EGGS

White hake eggs were collected in the southern Gulf of St. Lawrence in August and September (Markle and Frost 1985). Eggs collected on the Scotian Shelf in August and September were assumed to include white and red hakes (Markle *et al.* 1982). During the NEFSC MARMAP ichthyoplankton surveys (1978-1987), *Urophycis-Phycis* spp. eggs were collected across the continental shelf, on Georges Bank, and to a lesser degree, in the Gulf of Maine (Figure 10).

LARVAE

Collections of white hake larvae have been limited to the northern stock (Chenoweth 1973; Colton and St. Onge 1974; Bolz *et al.* 1981; Laroche 1982; Townsend 1984). Few larval data for white hake are available in the NEFSC MARMAP ichthyoplankton surveys. The distribution of *Urophycis* spp. larvae are summarized in Figure 11.

JUVENILES

Pelagic juveniles were distributed over Georges Bank and in the Gulf of Maine in May-June (Fahay 1987); they were collected in the Middle Atlantic Bight in June 1976 and May 1977 (Comyns and Grant 1993).

The NEFSC bottom trawl surveys did not collect white hake less than about 20 cm TL. Commercial landings (including discards) do not provide information on fishes less than about 25 cm TL (Burnett *et al.* 1984). Demersal juveniles in the Gulf of Maine and Georges Bank move inshore in the warmer months (Figure 7). In Massachusetts inshore waters, there is little difference between the distribution patterns of juveniles between spring and autumn (Figure 12).

Despite the reported presence of juvenile white hake in a southern New Jersey estuary (Thomas and Milstein 1973), they were not collected in recent studies in the Hudson-Raritan estuary (Wilk *et al.* 1996) or in Long Island Sound (Gottschall *et al.*, in review). A few juveniles (n = 48) were caught in Narragansett Bay during the 1990-1997 Rhode Island trawl surveys (T. Lynch, Rhode Island Department of Environmental Management, Divison of Fish and Wildlife, Marine Fisheries Section, Wickford, RI, personal communication).

ADULTS

The spatial distribution of adults in the Gulf of Maine and on Georges Bank indicates pronounced inshore movement in warmer months (Figure 8). In Massachusetts inshore waters, there is a difference in the distribution patterns of adults in spring and autumn (Figure 12). No white hake were reported in recent surveys of the Hudson-Raritan estuary (Wilk *et al.* 1996), Long Island Sound (Gottschall *et al.*, in review), or Narragansett Bay (T. Lynch, Rhode Island Department of Environmental Management, Divison of Fish and Wildlife, Marine Fisheries Section, Wickford, RI, personal communication).

STATUS OF THE STOCKS

The NEFSC bottom trawl surveys have been used to estimate the relative abundance and biomass of white hake. The autumn biomass index of white hake from the Gulf of Maine and Georges Bank-Middle Atlantic Bight stock has fluctuated without a consistent trend since the early 1970s (Figure 13).

The white hake stock is managed by the New England Fishery Management Council in accordance with the Multispecies Fishery Management Plan (NEFMC 1993). The stock is considered overfished when the 3-year moving average of the autumn index of stock abundance falls below the lowest quartile of the time series. Thus, white hake stocks in the Gulf of Maine and Georges Bank-Middle Atlantic Bight are not currently overfished (National Marine Fisheries Service 1997). However, the most recent survey suggests a decline in the index (Sosebee *et al.* 1998).

RESEARCH NEEDS

- Studies (e.g., genetics, otolith, cohort analysis, etc.) to determine whether white hake is a unit stock or multiple stocks and whether northern and southern stocks are truly separate.
- Times and locations of white hake spawning on Georges Bank and in the Middle Atlantic Bight and the habitat requirements of spawning adults.
- Identification of white hake eggs and larvae.
- Spatial and temporal distribution of white hake eggs and larvae.
- Habitat requirements for white hake eggs, larvae, and juveniles.
- Studies (e.g., tagging, more efficient gear to catch juveniles) to determine seasonal use of estuaries (e.g., residency during colder months) and nearshore waters.

ACKNOWLEDGMENTS

This review was prepared with assistance from members of the Essential Fish Habitat team. Luca Cargnelli, Jeffrey Cross, Michael Fahay, Sara Griesbach, Donna Johnson, Frank Steimle, Anne Studholme and Joseph Vitaliano provided valuable suggestions, reference materials, survey maps, histograms, food habit figures, and figures for fishery resources. Judy Berrien, Rande Ramsey-Cross, and Claire Steimle searched the reference literature. Special thanks to Kathy Sosebee and others at Woods Hole Laboratory, and Michael Pentony and others at New England Fishery Management Council for providing critical reviews and comments on an earlier draft.

REFERENCES CITED

- Able, K.W. and M.P. Fahay. 1998. The first year in the life of estuarine fishes in the Middle Atlantic Bight. Rutgers Univ. Press. New Brunswick, NJ. 342 p.
- Auster, P.J., R.J. Malatesta and S.C. LaRosa. 1995. Patterns of microhabitat utilization by mobile megafauna on the southern New England (USA) continental shelf and slope. Mar. Ecol. Prog. Ser. 127: 77-85.
- Beacham, T.D., and S.J. Nepszy. 1980. Some aspects of the biology of white hake, *Urophycis tenuis*, in the southern Gulf of St. Lawrence. J. Northwest Atl. Fish. Sci. 1: 49-54.
- Berrien, P. and J. Sibunka. 1999. Distribution patterns of fish eggs in the United States northeast continental shelf ecosystem, 1977-1987. NOAA Tech. Rep. NMFS 145. 310 p.
- Bigelow, H.B. and W.C. Schroeder. 1953. Fishes of the Gulf of Maine. U.S. Fish Wildl. Serv. Fish. Bull. 53. 577 p.
- Bolz, G.R., R.G. Lough and D.C. Potter. 1981. Autumn and winter abundance and distribution of ichthyoplankton on Georges Bank and Nantucket Shoals, 1974-76, with special emphasis on dominant species. *In* R. Lasker and K. Sherman eds. The early life history of fish: Recent studies. Rapp. P.-V. Reun. Cons. Int. Explor. Mer., 178: 168-170.
- Bowman, R.E. 1981. Food of 10 species of northwest Atlantic juvenile groundfish. Fish. Bull. (U.S.) 79: 200-206.
- Burnett, J., S.H. Clark and L. O'Brien. 1984. A preliminary assessment of white hake in the Gulf of Maine-Georges Bank area. U.S. Natl. Mar. Fish. Serv., Northeast Fish. Cent., Woods Hole Lab. Ref. Doc. 84-31. 33 p.
- Chang, S. 1990. Seasonal distribution patterns of commercial landings of 45 species off northeastern United States during 1977-88. NOAA Tech. Mem. NMFS-F/NEC-78. 130 p.
- Chenoweth, S.B. 1973. Fish larvae of the estuaries and coast of central Maine. Fish. Bull. (U.S.) 71: 105-113.
- Clay, D. and H. Clay. 1991. Determination of age and growth of white hake (*Urophycis tenuis* Mitchill) from the southern Gulf of St. Lawrence, Canada (including techniques for commercial sampling). Can. Tech. Rep. Fish. Aquat. Sci. 1828. 29 p.
- Colton, J.B., Jr. and J.M. St. Onge. 1974. Distribution of fish eggs and larvae in continental shelf waters, Nova Scotia to Long Island. Serial Atlas of the Marine Environment, Folio 23. Amer. Geog. Soc., NY.
- Colvocoresses, J.A. and J.A. Musick. 1984. Species associations and community composition of Middle Atlantic Bight continental shelf demersal fishes. Fish. Bull. (U.S.) 82: 295-313.

Cooper, R.A., P. Valentine, J.R. Uzmann and R.A. Slater. 1987. Submarine canyons. *In* R.H. Backus and D.W. Bourne eds. Georges Bank. p. 52-63. The MIT Press, Cambridge, MA.

- Fahay, M.P. 1983. Guide to the early stages of marine fishes occurring in the western North Atlantic Ocean, Cape Hatteras to the southern Scotian Shelf. J. Northwest Atl. Fish. Sci. 4: 1-423.
- Fahay, M.P. 1987. Larval and juvenile hakes (*Phycis*-Urophycis sp.) examined during a study of white hake (*Urophycis tenuis* Mitchill), in the Georges Bank-Gulf of Maine area. U.S. Natl. Mar. Fish. Serv., Northeast Fish. Cent., Sandy Hook Lab. Rep. No. 87-03. 22 p.
- Fahay, M.P. and K.W. Able. 1989. White hake, *Urophycis tenuis*, in the Gulf of Maine: spawning seasonality, habitat use, and growth in young of the year and relationships to the Scotian Shelf population. Can. J. Zool. 67: 1715-1724.
- Goode, G.B. 1884. The fisheries and fishery industries of the United States. Section I: Natural history of useful aquatic animals. Govt. Print. Office, Washington, DC. Plates.
- Gottschall, K., M.W. Johnson and D.G. Simpson. In review. The distribution and size composition of finfish, American lobster and long-finned squid in Long Island Sound based on the Connecticut Fisheries Division bottom trawl survey, 1984-1994. NOAA Tech. Rep.
- Heck, K.L. Jr., K.W. Able, M.P. Fahay and C.T. Roman. 1989. Fishes and decapod crustaceans of Cape Cod eelgrass meadows: Species composition, seasonal abundance patterns and comparison with unvegetated substrates. Estuaries 12: 59-65.
- Horne J.K. and S.E. Campana. 1989. Environmental factors influencing the distribution of juvenile groundfish in nearshore habitats of southwest Nova Scotia. Can. J. Fish. Aquat. Sci. 46: 1277-1286.
- Hunt, J.J. 1982. Age determination of white hake (Urophycis tenuis) in the Gulf of St. Lawrence. CAFSAC (Canadian Atlantic Fisheries Scientific Advisory Committee) Res. Doc. 82/25. 16 p.
- Lang, K.L., F.P. Almeida, G.R. Bolz and M.P. Fahay. 1996. The use of otolith microstructure in resolving issues of first year growth and spawning seasonality of white hake, *Urophycis tenuis*, in the Gulf of Maine-Georges Bank region. Fish. Bull. (U.S.) 94: 170-175.
- Langton, R.W., J.B. Pearce, J.A. Gibson eds. 1994. Selected living resources, habitat conditions, and human perturbations of the Gulf of Maine: Environmental and ecological considerations for fishery management. NOAA Tech. Mem. NMFS-NE-

106. 70 p.

- Laroche, J.L. 1982. Trophic patterns among larvae of five species of sculpins (Family: Cottidae) in a Maine estuary. Fish. Bull. (U.S.) 80: 827-840.
- MacDonald, J.S., M.J. Dadswell, R.G. Appy, G.D. Melvin and D.A. Methven. 1984. Fishes, fish assemblages, and their seasonal movements in lower Bay of Fundy and Passamaquoddy Bay, Canada. Fish. Bull. (U.S.) 82: 121-139.
- Markle, D.F. and L.-A. Frost. 1985. Comparative morphology, seasonality, and a key to planktonic fish eggs from Nova Scotian shelf. Can. J. Zool. 63: 246-257.
- Markle, D. F., D. A. Methven and L. J. Coates-Markle. 1982. Aspect of spatial and temporal co-occurrence in the life history stages of the sibling hakes, Urophycis chuss (Walbaum 1792) and Urophycis tenuis (Mitchill 1815) (Pisces: Gadidae). Can. J. Zool. 60: 2057-2078.
- Methven, D.A. 1985. Identification and development of larval and juvenile *Urophycis chuss*, *U. tenuis* and *Phycis chesteri* (Pisces, Gadidae) from the northwest Atlantic. J. Northwest Atl. Fish. Sci. 6: 9-20.
- Musick J.A. 1974. Seasonal distribution of sibling hakes, Urophycis chuss and U. tenuis (Pisces: Gadidae) in New England. Fish. Bull. (U.S.) 72: 481-495.
- National Marine Fisheries Service. 1997. Report to Congress. Status of fisheries of the United States. Report on the status of fisheries of the United States. September 1997. [Homepage of the National Marine Fisheries Service]. [Online]. Available: http://www. nmfs.gov/sfa/Fstatus.html.
- [NEFSC] New England Fishery Management Council. 1993. Final amendment #5 to the Northeast Multispecies Fishery Management Plan incorporating the supplemental environmental impact statement. Vol. 1. September 1993. NEFMC. [Saugus, MA.] 361 p.
- O'Brien, L., J. Burnett and R.K. Mayo. 1993. Maturation of nineteen species of finfish off the northeast coast of the United States, 1985-1990. NOAA Tech. Rep. NMFS 113. 66 p.
- Reid, R., F. Almeida, and C. Zetlin. 1999. Essential fish habitat source document: Fishery independent surveys, data sources, and methods. NOAA Tech. Mem. NMFS-NE-122. 39 p.
- Scott, J.S. 1982. Selection of bottom type by groundfishes of the Scotian Shelf. Can. J. Fish. Aquat. Sci. 39: 943-947.
- Scott, W. B. and M. G. Scott. 1988. Atlantic fishes of Canada. Can. Bull. Fish. Aquat. Sci. 219. 731 p.
- Sosebee, K.A., L. O'Brien and L.C. Hendrickson. 1998. A preliminary analytical assessment for white hake in the Gulf of Maine-Georges Bank region. U.S. Natl. Mar. Fish. Serv., Northeast Fish. Sci. Cent., Woods Hole Lab. Ref. Doc. 98-05. 96 p.
- Thomas, D.L. and C.B. Milstein. 1973. Ecological studies

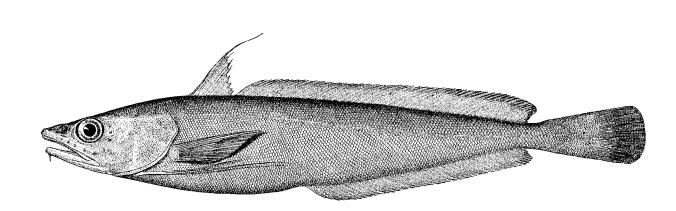
in the bays and other waterways near Little Egg Inlet and in the ocean in the vicinity of the proposed site for the Atlantic Generating Station, New Jersey. Progress report for period January-December 1972. Ichthyological Associates, Inc., Ithaca, NY. 1065 p.

- Townsend, D.W. 1984. Comparison of inshore zooplankton and ichthyoplankton populations of the Gulf of Maine. Mar. Ecol. Prog. Ser. 15: 79-90.
- Wilk, S.J., E.M. MacHaffie, D.G. McMillan, A.L. Pacheco, R.A. Pikanowski and L.L. Stehlik. 1996. Fish, megainvertebrates, and associated hydrographic observations collected in the Hudson-Raritan Estuary, January 1992-December 1993. U.S. Natl. Mar. Fish. Serv., Northeast Fish. Sci. Cent. Ref. Doc. 96-14. 95 p.
- Wroblewski, J.S. and J. Cheney. 1984. Ichthyoplankton associated with a warm core ring off the Scotian Shelf. Can. J. Fish. Aquat. Sci. 41: 294-303.

Table 1.	Summary of li	fe history and	habitat parameters	for white hake,	Urophycis tenuis.

Life Stage	Size and Growth	Geographic Location	Habitat	Substrate	Temperature	Prey	Predators	Time of Year
Eggs ¹	0.7-0.8 mm	Southern Gulf of St. Lawrence, Scotian Shelf	Planktonic; found in water column at 10- 250 m depth.	not applicable	Most abundant at water column temperatures of 7-20°C.		Eaten by own and other species.	AugSept.
Larvae ²	4-16 mm	Scotian Shelf, Georges Bank, Gulf of Maine, Middle Atlantic Bight	Planktonic; found in water column at 10- 150 m depth.	not applicable	Most abundant at water column temperatures of 10-18°C.		Eaten by adults of own and other species.	AugSept. AugSept. May
Pelagic Juveniles ³	< 60 mm TL	Georges Bank, Gulf of Maine, Middle Atlantic Bight	Found in some New England and Canadian estuaries. Located in water column until settlement; in upper water column during daytime.	not applicable	Not available		Eaten by adults of own and other species, also sea birds.	May-June June-Sept.
Demersal Juveniles ⁴	< 35 cm TL	Little Egg Inlet, NJ Gulf of Maine Georges Bank Middle Atlantic Bight	Found in eelgrass beds in estuaries. Most abundant inshore at depths of 5-75 m (spring), and 5-50 m (autumn); and offshore at 50- 225 m (spring), and 5-175 m (autumn).	Muddy and fine grained sandy bottom sediment.	Most abundant inshore at 4- 14°C (spring), and 8-19°C (autumn); most abundant offshore at 4-9°C (spring), and 7- 16°C (autumn).	Prey on polychaetes, small shrimps and other crustaceans.	Eaten by adults of own and other species.	May-June June-Sept.
Adults ⁵	≥ 35 cm TL	Gulf of St. Lawrence, Scotian Shelf, Georges Bank, Gulf of Maine, Middle Atlantic Bight	Oceanic current and circulation are critical for white hake distribution and recruitment. Most abundant inshore at depths of 5-45 m (spring), and 30-75 m (autumn); and offshore at 50-325 m (spring), and 50-275 m (autumn).	Muddy and fine grained sandy bottom sediment.		Prey on small fishes (including own species), shrimps and other crustaceans.		Year round

¹ Markle *et al.* (1982), Markle and Frost (1985)
² Markle *et al.* (1982), Wroblewski and Cheney (1984), Methven (1985), Fahay and Able (1989), Able and Fahay (1998)
³ Fahay (1987), Fahay and Able (1989), Comyns and Grant (1993), Lang *et al.* (1996)
⁴ Thomas and Milstein (1973), Markle *et al.* (1982), MacDonald *et al.* (1984), Heck *et al.* (1989)
⁵ Markle and Frost (1985), Fahay and Able (1989), Chang (1990)



Page 8

Figure 1. The white hake, Urophycis tenuis (from Goode 1884).

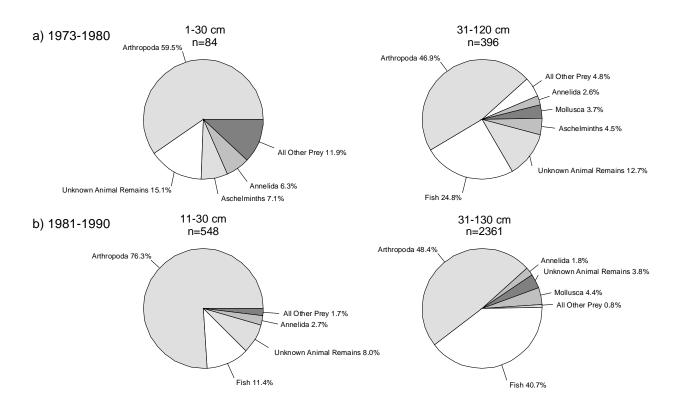


Figure 2. Abundance (percent occurrence) of the major prey items of white hake collected during NEFSC bottom trawl surveys from 1973-1980 and 1981-1990. The 1/11-30 cm size range corresponds, at least roughly, to juveniles, and the 31-120/130 cm size class corresponds to adults. The category "unknown animal remains" refers to unidentifiable animal matter. Methods for sampling, processing, and analysis of samples differed between the time periods [see Reid *et al.* (1999) for details].

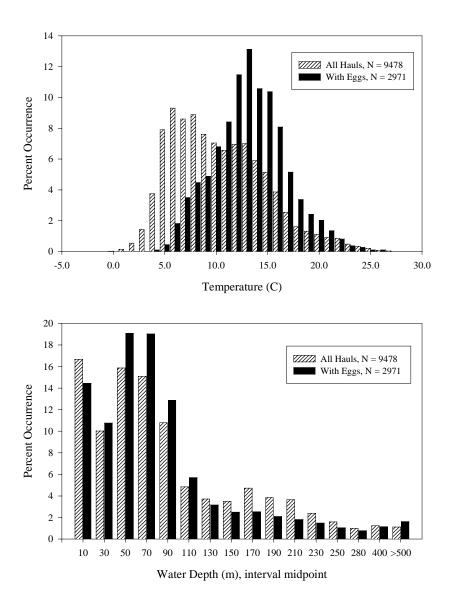


Figure 3. Abundance of hake (*Urophycis* and *Phycis* spp.) eggs relative to mean water temperature (°C) and depth (m) from NEFSC MARMAP ichthyoplankton surveys, 1978-1987 (all years combined).

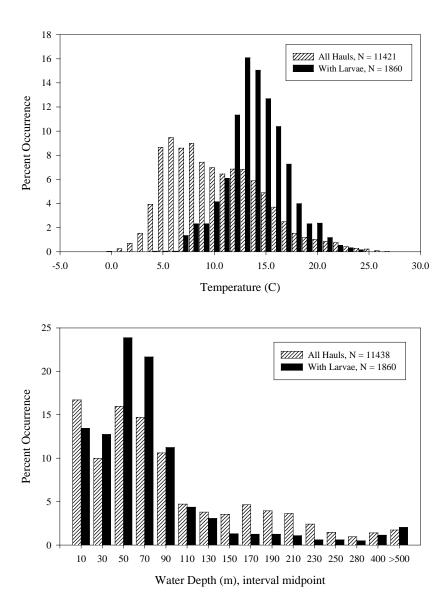


Figure 4. Abundance of white hake and *Urophycis* spp. larvae relative to mean water temperature (°C) and depth (m) from NEFSC MARMAP ichthyoplankton surveys, 1977-1987 (all years combined).

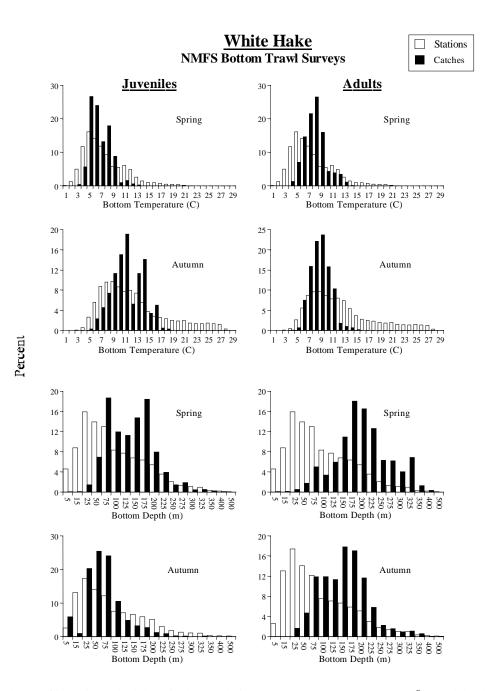


Figure 5. Abundance of juvenile and adult white hake relative to bottom water temperature ($^{\circ}$ C) and depth (m) based on NEFSC bottom trawl surveys for spring (1968-1997, all years combined) and autumn (1963-1996, all years combined). Open bars represent the proportion of all stations surveyed, while solid bars represent the proportion of the sum of all standardized catches (number/10 m²).

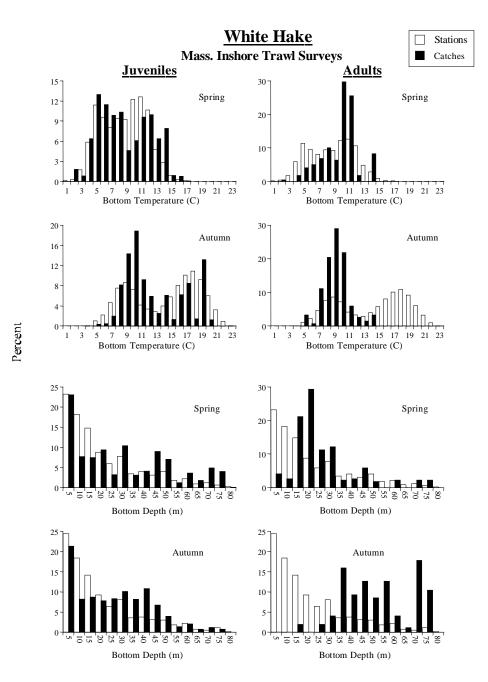


Figure 6. Abundance of juvenile and adult white hake relative to bottom water temperature ($^{\circ}$ C) and depth (m) based on Massachusetts inshore bottom trawl surveys (spring and autumn 1978-1996, all years combined). Open bars represent the proportion of all stations surveyed, while solid bars represent the proportion of the sum of all standardized catches (number/10 m²).

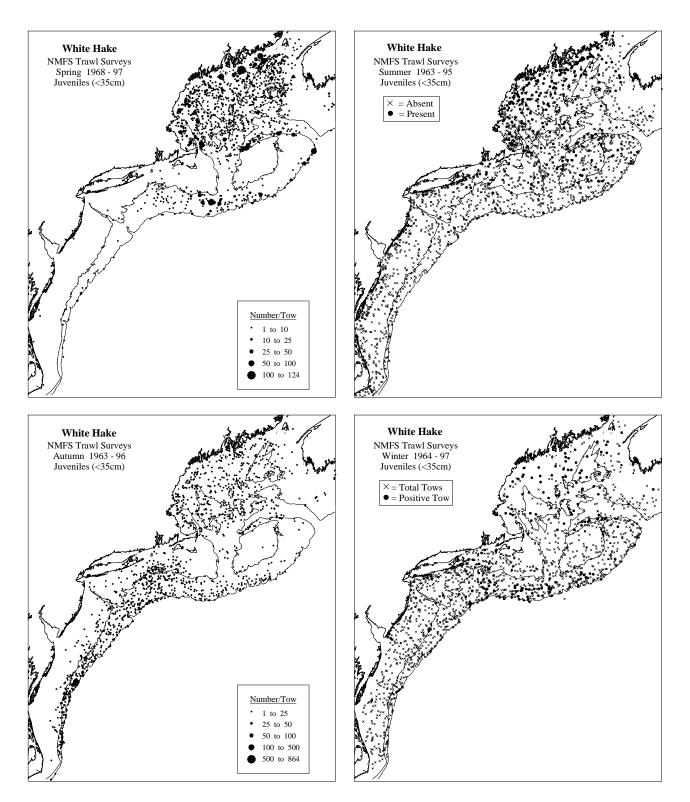


Figure 7. Distribution of juvenile white hake (< 35 cm) collected during NEFSC bottom trawl surveys during all seasons from 1963-1997. Densities are represented by dot size in spring and fall plots, while only presence and absence are represented in winter and summer plots [see Reid *et al.* (1999) for details].

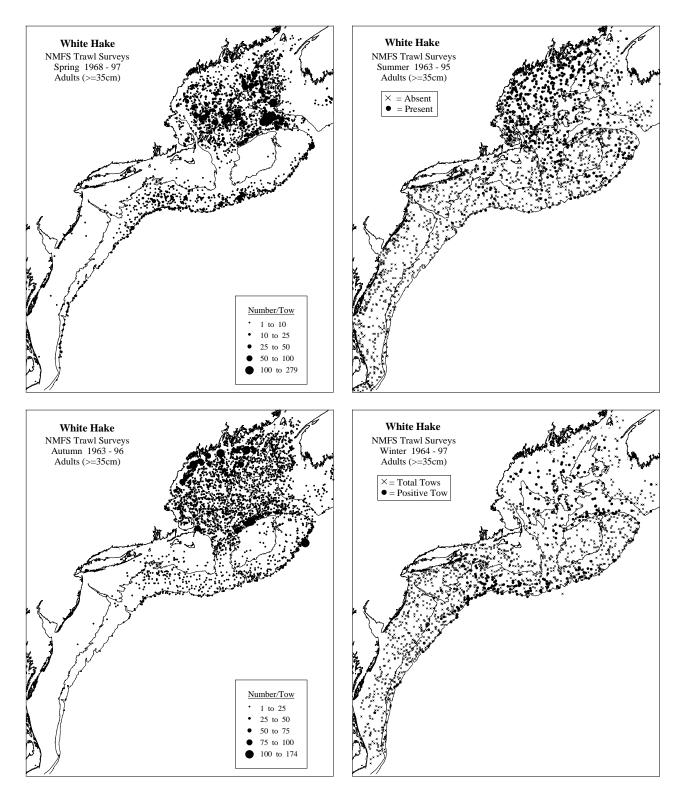


Figure 8. Distribution of adult white hake (\geq 35 cm) collected during NEFSC bottom trawl surveys during all seasons from 1963-1997. Densities are represented by dot size in spring and fall plots, while only presence and absence are represented in winter and summer plots [see Reid *et al.* (1999) for details].

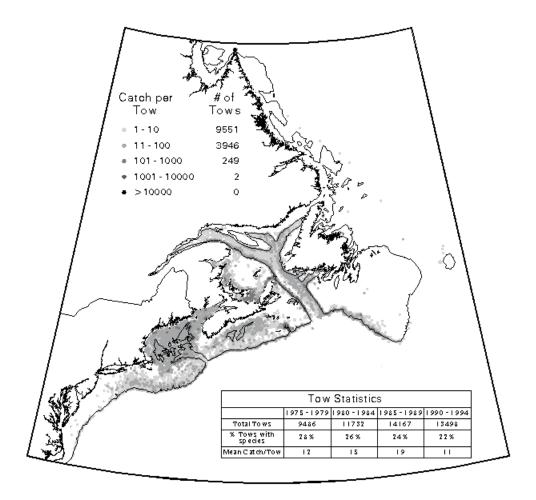


Figure 9. Distribution and abundance of white hake from Newfoundland to Cape Hatteras during 1975-1994. Data are from the U.S. NOAA/Canada DFO East Coast of North America Strategic Assessment Project (http://www-orca.nos. noaa.gov/projects/ ecnasap/ecnasap_table1.html).

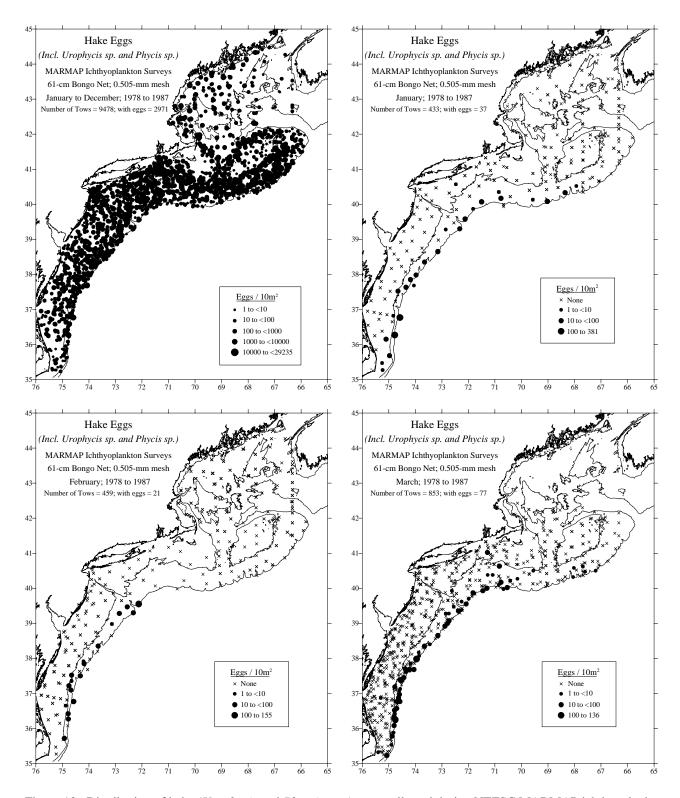


Figure 10. Distribution of hake (*Urophycis* and *Physcis* spp.) eggs collected during NEFSC MARMAP ichthyoplankton surveys from January to December, 1978-1987 [see Reid *et al.* (1999) for details].

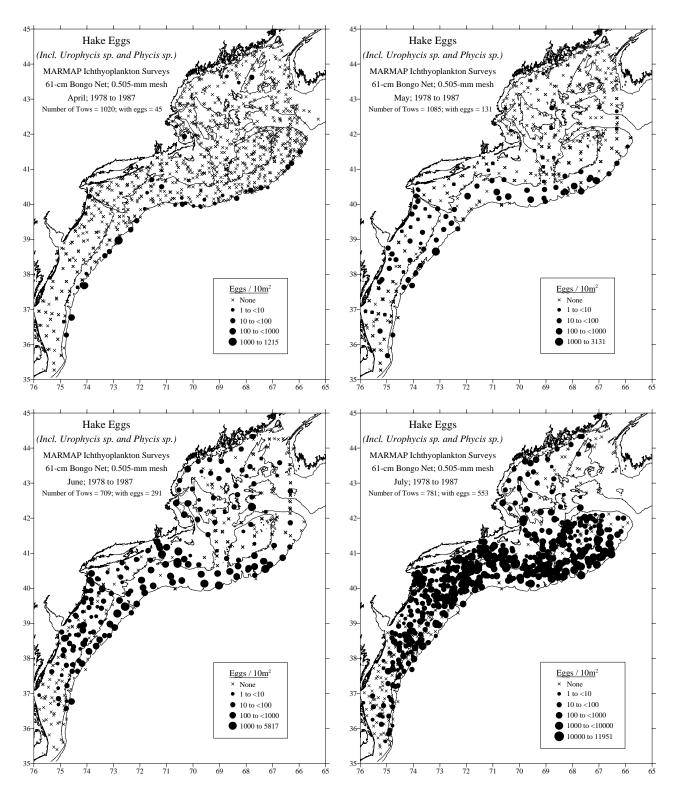


Figure 10. cont'd.

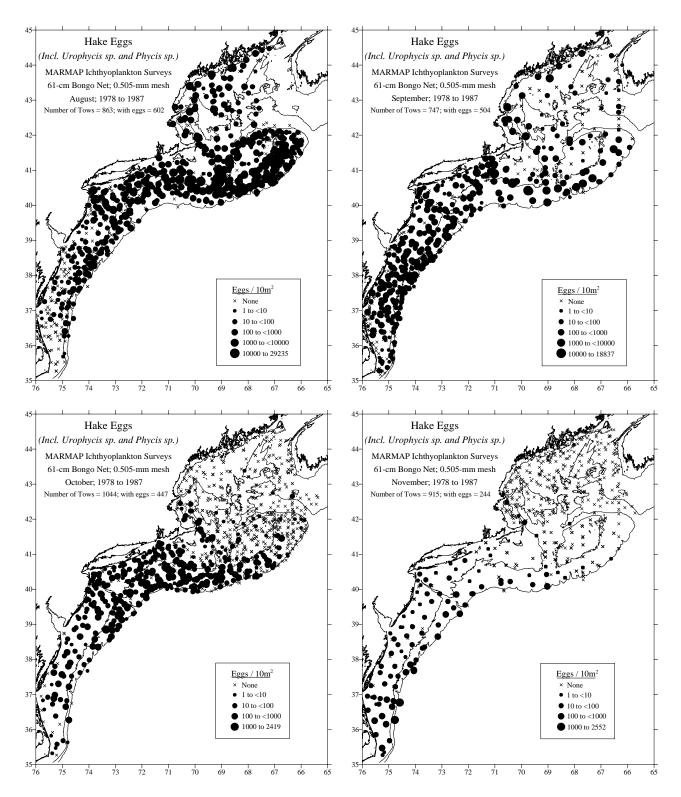


Figure 10. cont'd.

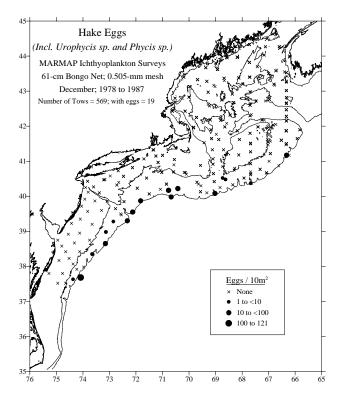


Figure 10. cont'd.

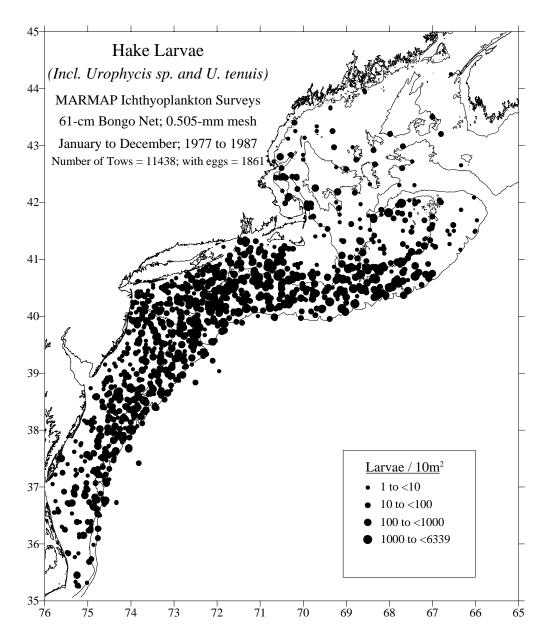


Figure 11. Distribution of white hake and *Urophycis* spp. larvae collected during NEFSC MARMAP ichthyoplankton surveys from January to December, 1977-1987 (all months combined) [see Reid *et al.* (1999) for details].



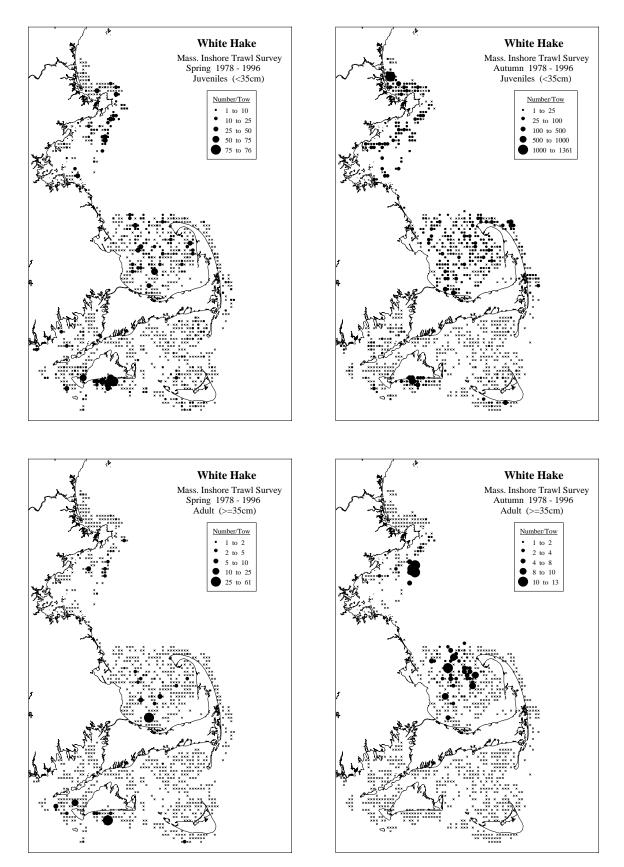


Figure 12. Distribution of juvenile and adult white hake in Massachusetts coastal waters during spring and autumn Massachusetts trawl surveys, 1978-1996 [see Reid *et al.* (1999) for details].

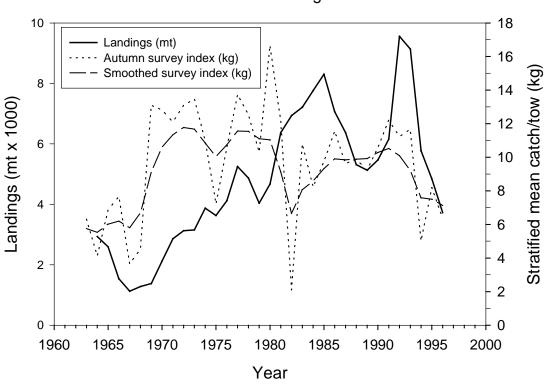


Figure 13. Commercial landings (mt), NEFSC autumn bottom trawl survey indices (stratified mean catch per tow), and smoothed survey indices (3 year moving average of first order autoregression model) for white hake in the Gulf of Maine-Georges Bank region.

Gulf of Maine - Georges Bank

Manuscript Qualification

This series represents a secondary level of scientific publishing in the National Marine Fisheries Service (NMFS). For all issues, the series employs thorough internal scientific review, but not necessarily external scientific review. For most issues, the series employs rigorous technical and copy editing. Manuscripts that may warrant a primary level of scientific publishing should be initially submitted to one of NMFS's primary series (*i.e.*, *Fishery Bulletin*, *NOAA Technical Report NMFS*, or *Marine Fisheries Review*).

Identical, or fundamentally identical, manuscripts should not be concurrently submitted to this and any other publication series. Manuscripts which have been rejected by any primary series strictly because of geographic or temporal limitations may be submitted to this series.

Manuscripts by Northeast Fisheries Science Center (NEFSC) authors will be published in this series upon approval by the NEFSC's Deputy Science & Research Director. Manuscripts by non-NEFSC authors may be published in this series if: 1) the manuscript serves the NEFSC's mission; 2) the manuscript meets the Deputy Science & Research Director's approval; and 3) the author arranges for the printing and binding funds to be transferred to the NEFSC's Research Communications Unit account from another federal account. For all manuscripts submitted by non-NEFSC authors and published in this series, the NEFSC will disavow all responsibility for the manuscripts' contents; authors must accept such responsibility.

The ethics of scientific research and scientific publishing are a serious matter. All manuscripts submitted to this series are expected to adhere -- at a minimum -- to the ethical guidelines contained in Chapter 1 ("Ethical Conduct in Authorship and Publication") of the *CBE Style Manual*, fifth edition (Chicago, IL: Council of Biology Editors). Copies of the manual are available at virtually all scientific libraries.

Manuscript Preparation

Organization: Manuscripts must have an abstract, table of contents, and -- if applicable -- lists of tables, figures, and acronyms. As much as possible, use traditional scientific manuscript organization for sections: "Introduction," "Study Area," "Methods & Materials," "Results," "Discussion" and/or "Conclusions," "Acknowledgments," and "References Cited."

Style: All NEFSC publication and report series are obligated to conform to the style contained in the most recent edition of the *United States Government Printing Office Style Manual*. That style manual is silent on many aspects of scientific manuscripts. NEFSC publication and report series rely more on the *CBE Style Manual*, fifth edition.

For in-text citations, use the name-date system. A special effort should be made to ensure that the list of cited works contains all necessary bibliographic information. For abbreviating serial titles in such lists, use the most recent edition of the *Serial Sources for the BIOSIS Previews Database* (Philadelphia, PA: Biosciences Information Service). Personal communications must include date of contact and full name and mailing address of source.

For spelling of scientific and common names of fishes, mollusks, and decapod crustaceans from the United States and Canada, use *Special Publications* No. 20 (fishes), 26 (mollusks), and 17 (decapod crustaceans) of the American Fisheries Society (Bethesda, MD). For spelling of scientific and common names of marine mammals, use *Special Publication* No. 4 of the Society for Marine Mammalogy (Lawrence, KS). For spelling in general, use the most recent edition of *Webster's Third New International Dictionary of the English Language Unabridged* (Springfield, MA: G.&C. Merriam).

Typing text, tables, and figure captions: Text, including tables and figure captions, must be converted to, or able to be coverted to, WordPerfect. In general, keep text simple (*e.g.*, don't switch fonts, don't use hard returns within paragraphs, don't indent except to begin paragraphs). Especially, don't use WordPerfect graphics for embedding tables and figures in text. If the automatic footnoting function is used, also save a list of footnotes as a separate WordPerfect file. When the final draft is ready for review, save the text, tables, figure captions, footnotes, and front matter as separate document files.

Tables should be prepared using all tabs or all spaces between columnar data, but not a combination of the two. Figures must be original (even if oversized) and on paper; they cannot be photocopies (*e.g.*, Xerox) unless that is all that is available, nor be on disk. Except under extraordinary circumstances, color will not be used in illustrations.

Manuscript Submission

Authors must submit one paper copy of the double-spaced manuscript, one magnetic copy on a disk, and original figures (if applicable). NEFSC authors must include a completely signedoff "NEFSC Manuscript/Abstract/Webpage Review Form." Non-NEFSC authors who are not federal employees will be required to sign a "Release of Copyright" form.

Send all materials and address all correspondence to:

Jon A. Gibson, Biological Sciences Editor Northeast Fisheries Science Center National Marine Fisheries Service 166 Water Street Woods Hole, MA 02543-1026 USA

NORTHEAST FISHERIES SCIENCE CENTER

Dr. Michael P. Sissenwine, Science & Research Director CAPT John T. Moakley, Operations, Management & Information Services Staff Chief Teri L. Frady, Research Communications Unit Chief Jon A. Gibson, Biological Sciences Editor & Laura S. Garner, Editorial Assistant Research Communications Unit Northeast Fisheries Science Center National Marine Fisheries Service, NOAA 166 Water St. Woods Hole, MA 02543-1026

STANDARD MAIL A

Publications and Reports of the Northeast Fisheries Science Center

The mission of NOAA's National Marine Fisheries Service (NMFS) is "stewardship of living marine resources for the benefit of the nation through their science-based conservation and management and promotion of the health of their environment." As the research arm of the NMFS's Northeast Region, the Northeast Fisheries Science Center (NEFSC) supports the NMFS mission by "planning, developing, and managing multidisciplinary programs of basic and applied research to: 1) better understand the living marine resources (including marine mammals) of the Northwest Atlantic, and the environmental quality essential for their existence and continued productivity; and 2) describe and provide to management, industry, and the public, options for the utilization and conservation of living marine resources and maintenance of environmental quality which are consistent with national and regional goals and needs, and with international commitments." Results of NEFSC research are largely reported in primary scientific media (*e.g.*, anonymously-peer-reviewed scientific journals). However, to assist itself in providing data, information, and advice to its constituents, the NEFSC occasionally releases its results in its own media. Those media are in three categories:

NOAA Technical Memorandum NMFS-NE -- This series is issued irregularly. The series includes: data reports of longterm or large area studies; synthesis reports for major resources or habitats; annual reports of assessment or monitoring programs; documentary reports of oceanographic conditions or phenomena; manuals describing field and lab techniques; literature surveys of major resource or habitat topics; findings of task forces or working groups; summary reports of scientific or technical workshops; and indexed and/or annotated bibliographies. All issues receive internal scientific review and most issues receive technical and copy editing. Limited free copies are available from authors or the NEFSC. Issues are also available from the National Technical Information Service, 5285 Port Royal Rd., Springfield, VA 22161.

Northeast Fisheries Science Center Reference Document -- This series is issued irregularly. The series includes: data reports on field and lab observations or experiments; progress reports on continuing experiments, monitoring, and assessments; background papers for scientific or technical workshops; and simple bibliographies. Issues receive internal scientific review but no technical or copy editing. No subscriptions. Free distribution of single copies.

Fishermen's Report and The Shark Tagger -- The **Fishermen's Report** (FR) is a quick-turnaround report on the distribution and relative abundance of commercial fisheries resources as derived from each of the NEFSC's periodic research vessel surveys of the Northeast's continental shelf. There is no scientific review, nor any technical or copy editing, of the FR; copies are available through free subscription. *The Shark Tagger* (TST) is an annual summary of tagging and recapture data on large pelagic sharks as derived from the NMFS's Cooperative Shark Tagging Program; it also presents information on the biology (movement, growth, reproduction, etc.) of these sharks as subsequently derived from the tagging and recapture data. There is internal scientific review, but no technical or copy editing, of the TST; copies are available only to participants in the tagging program.

To obtain a copy of a technical memorandum or a reference document, or to subscribe to the fishermen's report, write: Research Communications Unit, Northeast Fisheries Science Center, 166 Water St., Woods Hole, MA 02543-1026. An annual list of NEFSC publications and reports is available upon request at the above address. Any use of trade names in any NEFSC publication or report does not imply endorsement.