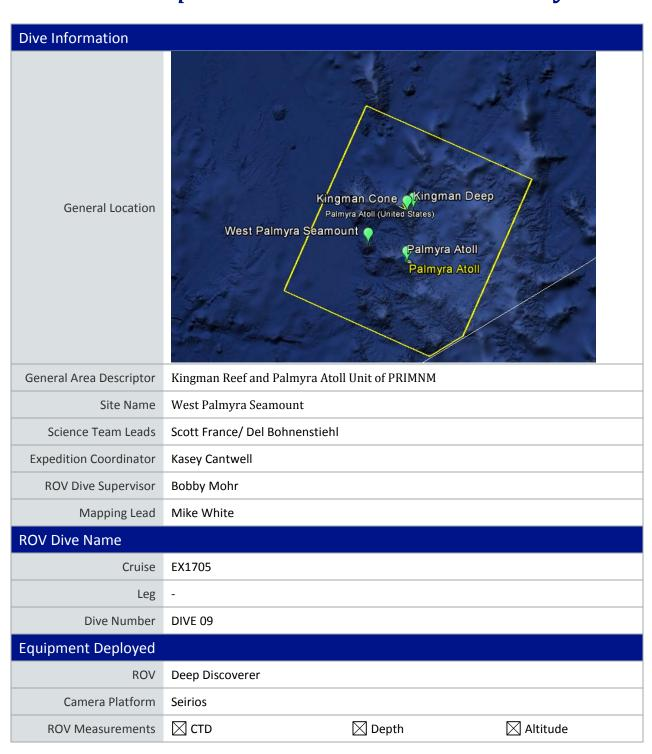


## Okeanos Explorer ROV Dive Summary



	Scanning Sonar	USBL Position		
		⊠ Roll	⊠ HD Camera 1	
	HD Camera 2	∑ Low Res Cam 1	∑ Low Res Cam 2	
		∑ Low Res Cam 4	∑ Low Res Cam 5	
Equipment Malfunctions	Only D2's LSS was operational.			
	Dive Summary: EX1705_DIVE09			
ROV Dive Summary (from processed ROV data)	In Water: 2017-05-10T19:32:29.805000 05°, 51.161' N ; 162°, 30.631' W			
	Out Water: 2017-05-10T23:52:19.135000 05°, 51.193' N; 162°, 30.295' W			
	Off Bottom:	ottom: 2017-05-10T22:37:49.761000 05°, 51.135' N ; 162°, 30.674' W		
	On Bottom: 2017-05-10T20:49:21.073000 05°, 51.173' N; 162°, 30.572' W			
	Dive duration: 4:19:49			
	Bottom Time:	1:48:28		
	Max. depth: 2171.8 m			
Special Notes	Dive ended early due to rising sea state and high winds.			
	Name	Affiliation	Email	
	Amanda Netburn	NOAA OER	amanda.netburn@noaa.gov	
Scientists Involved (please provide name, location, affiliation, email)	Asako Matsumoto	Planetary Exploration Research Center (PERC), Chiba Institute of Technology (Chitech)	amatsu@gorgonian.jp	
	Astrid Leitner	University of Hawaii Manoa	Aleitner245@gmail.com,	
	Bruce Mundy	NOAA NMFS Pacific Islands Fisheries Science Center	Bruce.Mundy@noaa.gov	
	Charlie Wilkens	NOAA Ship Okeanos Explorer	charles.e.wilkins@noaa.gov	
	Chris Mah	Dept. of Invertebrate Zoology, NMNH Smithsonian Institution	brisinga@gmail.com	



	C1 1			
	Christopher Kelley	University of Hawaii	ckelley@hawaii.edu	
	Del Bohnenstiehl	North Carolina State University	drbohnen@ncsu.edu	
	Heidi Hirsh	NOAA NMFS PIRO Marine National Monuments Program	heidi.hirsh@noaa.gov	
	Jaymes Awbrey	University of Louisiana, Lafayette	jawbrey@louisiana.edu	
	Jessica Robinson			
	Kasey Cantwell	OER	kasey.cantwell@noaa.gov	
	Kevin Jerram	University of New Hampshire	kjerram@ccom.unh.edu	
	Kristen Mello	The Center for Coastal and Ocean Mapping	kmello@ccom.unh.edu	
	Les Watling	University of Hawaii at Manoa	watling@hawaii.edu	
	Mashkoor Malik	OER	mashkoor.malik@noaa.gov	
	Mike White	OER	michael.white@noaa.gov	
	Neah Baechler	Contractor	Neah.baechler@gmail.com	
	Scott France	University of Louisiana at Lafayette	france@louisiana.edu	
	Sonia Rowley	University of Hawai'i at Manoa	srowley@hawaii.edu	
	Timothy Shank	Woods Hole Oceanographic Institution	tshank@whoi.edu	
	Tina Molodtsova	P.P. Shirshov Institute of Oceanology RAS	tina@ocean.ru; tina.molodtsova@gmail.com	
Purpose of the Dive	This dive will investigate the distribution and abundance of benthic fauna, map substrate composition in order to evaluate the relationship between faunal communities and substrate type, collect rock and crust samples to determine their geological and geochemical properties.			
	The dive climbed the eastern flank of an unnamed seamount located to the west of Palmyra Atoll between 2140 m and 2090 m depth. Mncrusted volcanic rocks were exposed on the seafloor. Light-colored sediments were pooled in small areas with symmetric ripples formed by bottom-currents. The dive was ended early due to weather and no geologic samples were collected.			
	We settled in an area of exposed rock with little sediment cover, but the sessile fauna			



## **Dive Summary**

were relatively sparse. At the landing site was a patch of >30 anemones on the face of a rock, along with a corallimorph, stalked glass sponge (*Caulophacus*), bryozoans, comatulid crinoid, and *Culeolus* tunicate (Pyuridae) in the immediate area. Several more *Culeolus* were seen as the dive progressed, as well as many individuals of what we believed to be a low-mound solitary ascidean.

In no large area could the sessile fauna be described as in high density, but sessile fauna were seen regularly throughout the dive track. Black corals were the dominant sessile fauna on the dive, with Bathypathes most common; close-ups of some showed polynoid polychaetes nestled among polyps on the main axis, a common association for this taxon. One colony showed a pinnule (side branch) stripped of 5 or 6 polyps and a small animal adjacent to the live polyps. After some deliberation we identified it as an ascothoracid, a crustacean parasite closely related to cirripede barnacles. Ectoparasitic ascothoracids are considered the more primitive form among the group (ectoparasites being derived and more common). None of the scientists in the chatroom at the time had previously seen an ectoparasitic ascothoracid, let alone one in the deep sea or one that may have been actively preying on a coral. Ascothoracid species in the genus Synagoga are known ectoparasites of antipatharians. Other black corals observed were Stauropathes (our first of the leg?), Parantipathes, Trissopathes, and two species of Stichopathes (including a colony with what appeared to be a dumbo octopus egg attached to a portion of the axis with the tissue removed).

A unique predation event was observed at 2140 m depth: A solasterid sea star (*Lophaster*) was seen perched over and presumably feeding on a comatulid crinoid. According to Chris Mah (NMNH), this is the first record of *Lophaster* from this area, the deepest known record for encountering *Lophaster*, and the first observation of this genus feeding. Other members of the Solasteridae are known predators of echinoderms.

Several *Paragorgia* with asteoschematid ophiuroids were seen, all of which were being overgrown by a yellow zoanthid; initially we saw red color morphs of *Paragorgia*, but at 2120 m these were replaced by white morphs. Other corals observed included sea pens - *?Calibelemnon* (rock pen), *Pennatula* (common in sediment patches among the exposed rock bottom), *?Protoptilum*; chrysogorgiids - *Chrysogorgia* (with chirostylid), *Pleurogorgia*, and a *Metallogorgia* skeleton overgown with hydroids and stalked barnacles and also with what appeared to be a dumbo octopus egg attached; *Anthomastus*; and unbranched bamboo coral.

Sponges were infrequent and only hexactinellids were noted: Pheronemadidae, Farreidae (?Aspidoscopulia), and Euplectellidae (?Amphidiscella), the latter by a skeleton only.

Only a single fish was seen associated with the bottom: a macrourid Rattail, probably *Coryphaenoides armatus*, at 2096 m.

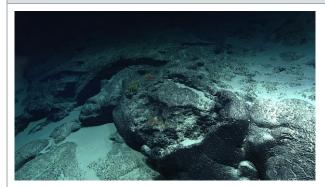
Other biology observations included four species of holothurian, a *Plesiodiadema* urchin, a slime star (*Hymenaster*), Myxasteridae (*Asthenactis*), Ophiacanthidae crawling over the rock surface, a solitary giant hydroid (Corymorphidae), and sessile barnacles aligned in linear rows on vertical edge of rock.

Overall Map of the ROV Dive Area





Representative Photos of the Dive






Mn-crusted rocks

Two low-mound solitary ascideans share a rock with black corals *Stauropathes* and *Parantipathes* (with a galatheid squat lobster) and *Chrysogorgia*.)






Characteristic geology of the seafloor

A solasterid sea star (*Lophaster*) perched over and presumably feeding on a comatulid crinoid





Stichopathes black coral with what appears to be a dumbo octopus egg

Ectoparasitic ascothoracid on black coral Bathypathes

## Samples Collected

No samples were collected during this dive.

## Please direct inquiries to:

NOAA Office of Ocean Exploration & Research 1315 East-West Highway (SSMC3 10th Floor) Silver Spring, MD 20910 (301) 734-1014

