OKEANOS EXPLORER ROV DIVE SUMMARY

Site Name	Rosebud				
ROV Lead/ Expedition Coordinator	Dave Lovalvo/ Jeremy Potter		Nor		
General Area Descriptor	Rosebud hydrothermal vent site, ~300nm northwest of the Galapagos Islands			All	
ROV Dive Name	Cruise Season	Leg		Dive Number	
	EX1103	2		DIVE07	
Equipment Deployed	ROV: Little Hercules				
	Camera Platfom:				
	CTD Scanning Sonar	Depth USBL Position		Altitude Heading	
ROV Measurements	Image: Scalining Sonar Image: Scalining Sonar			HD Camera	
	Low Res Cam 1	Low Res Cam 2			
Equipment Malfunctions	None				
ROV Dive Summary (From processed ROV data)	Dive Summary: DIVE07_20110720 AAAAAAAAAAAAAAAAAAAAAAAAAAAAAAAAAAAA				
Special Notes	Click here to enter text.				
Scientists Involved (please provide name / location / affiliation / email)	Timothy M. Shank/ Okeanos Explorer Lead Scientist/WHOI/tshank@whoi.edu Edward T. Baker/NOAA-PMEL, Washington/Edward.baker@noaa.gov Robert W. Embley/NOAA-PMEL, Oregon/Robert.w.embley@noaa.gov Stephen Hammond/ NOAA-PMEL, Oregon/Stephen.r.hammond@noaa.gov James F. Holden/ UMASS Amherst/jholden@microbio.umass.edu Scott White/University of South Carolina/swhite@geol.sc.edu Sharon L. Walker/ NOAA-PMEL, Washington/sharon.l.walker@noaa.gov Santiago Herrera/ WHOI Exploration Command Center/WHOI/sherrera@whoi.edu T. Jennifer Lin/UMASS Amherst/tjennlin@gmail.com Catriona Munro/ WHOI Exploration Command Center WHOI/catmunro89 @gmail.com				

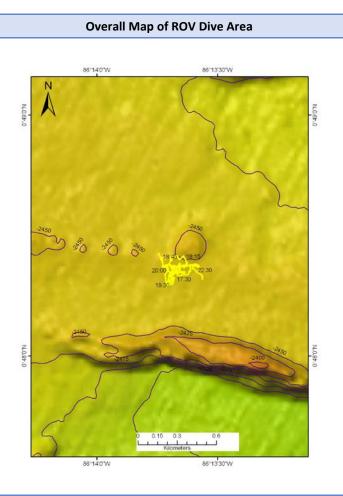
Taylor Heyl/ WHOI Exploration Command Center/WHOI/theyl@whoi.edu			
Lucy C. Stewart/ UMASS Amherst/lsteweart@cns.umass.edu			
Mashkoor Malik/ NOAA Office of Ocean Exploration & Research/mashkoor.malik@noaa.gov			
Meme Lobecker/ NOAA Office of Ocean Exploration & Research/ Elizabeth.Lobecker@noaa.gov			

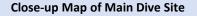
Purpose of the Dive


To locate an area that hosts the Rosebud hydrothermal vent site at 2450m for further exploration of the Rift in this region, which will likely be along east -west trending fissures just north of the field. Rosebud has not been visited since 2005, when Riftia tubeworms and bathymodiolid mussels dominated vent openings. The field was 60m x 40m with white seafloor markers, "A" and "B" on the eastern side, "F" and "L" centrally located, and "C" on the western side.

Description of the Dive:

On this descent, we saw an abundance of squid- down to at least 500m as well as what appear to be larvaceans/ctenophores. Once on the seafloor, we observed collapsed margins and traversed over a North-south running unsedimented lobate lava flow. Little Hercules continued to follow along collapsed features, over pillow lavas with multiple dandelion siphonophores but no sites of active hydrothermal venting were found during this dive. The lack of biota and presence of vitreous sheet flows suggests that this site may have experienced an eruption subsequent to the last previous dive at the site in 2005.







Representative Photos of the Dive				
Collapsed top of an inflated lobate lava crust cooled as the lava drained out o eruption. Several layers of collapse cru the hole. A number of these were s	f the bubble during the ust can be seen inside of	Collapsed margins of lobate flow		
Please direct inquiries to:	NOAA Office of Ocean Exploration & Research 1315 East-West Highway (SSMC3 10 th Floor) Silver Spring, MD 20910 (301) 734-1014			