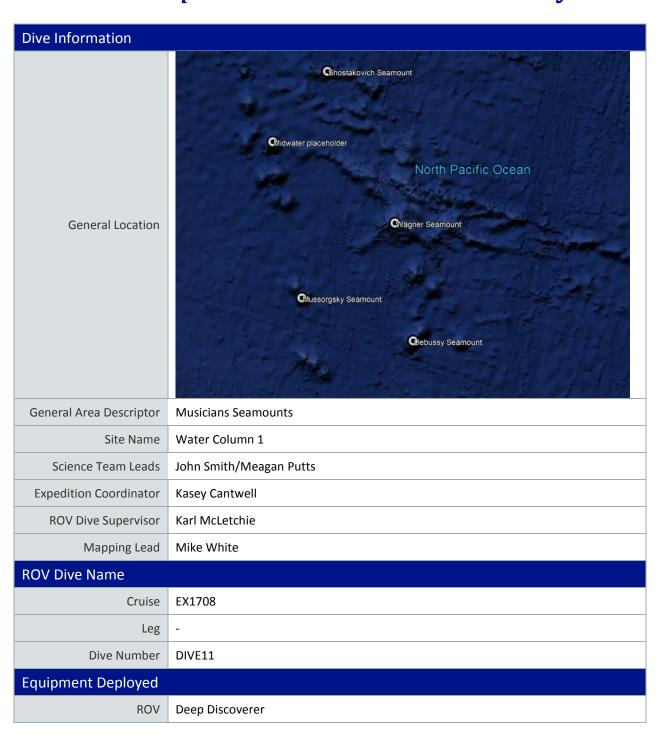


## Okeanos Explorer ROV Dive Summary



| Camera Platform  | Seirios  |                            |                  |   |  |
|--|--|----------------------------|------------------|---|--|
| ROV Measurements   | ⊠ стD  |                            | □ Depth          | Altitude  |  |
|  | Scanning Sonar   |                            | USBL Position    | Heading   |  |
|  |  |                            | ⊠ Roll           | ⊠ HD Camera 1   |  |
|  | HD Camera 2  |                            |                  | ☑ Low Res Cam 2   |  |
|  | ∑ Low Res Cam 3  |                            | ⊠ Low Res Cam 4  | ☑ Low Res Cam 5   |  |
| Equipment Malfunctions   |  |                            |                  |   |  |
| ROV Dive Summary<br>(from processed ROV<br>data)                                 | Dive Summary: EX1708_DIVE11  |                            |                  |   |  |
|  | In Water: 2017-09-17T18:28:09.192000<br>31°, 41.995' N ; 165°, 00.278' W |                            |                  |   |  |
|  | Out Water: 2017-09-18T02:29:40.314000 31°, 41.557' N ; 165°, 00.294' W   |                            |                  |   |  |
|  | Dive duration: 8:1:31  |                            |                  |   |  |
|  | Bottom Time: N/A   |                            |                  |   |  |
|  | Max. depth: 1003.0 m   |                            |                  |   |  |
| Special Notes  |  |                            |                  |   |  |
| Scientists Involved<br>(please provide name,<br>location, affiliation,<br>email) | Name   | Email                      |                  | Affiliation   |  |
|  | Adrienne<br>Copeland   | adrienne.copeland@noaa.gov |                  | NOAA  |  |
|  | Allen Collins  | collinsa@s                 | ii.edu           | SI National Museum of<br>Natural History                    |  |
|  | Allison Miller   | allison_m                  | iller@nps.gov    | National Park Service                                       |  |
|  | Amanda<br>Netburn  | amanda.r                   | netburn@noaa.gov | NOAA OER  |  |
|  | Anni<br>Vuorenkoski<br>Dalgleish   | adalglei@                  | )fau.edu         | CIOERT / Harbor Branch<br>Oceanographic Institute<br>at FAU |  |
|  | Charlie Wilkens  | charles.e.wilkins@noaa.gov |                  | NOAA Ship Okeanos<br>Explorer (NOAA OMAO)                   |  |
|  | Dhugal Lindsay   | dhugal@jamstec.go.jp       |                  | JAMSTEC   |  |
|  | Don kobayashi  | donald.ko                  | bayashi@noaa.gov | PIFSC   |  |
|  | George<br>Matsumoto  | mage@m                     | bari.org         | MBARI   |  |



|                         | Heather Judkins   | Judkins@mail.usf.edu           | USFSP  |  |  |
|-------------------------|---|--------------------------------|--|--|--|
|                         | Hidaka-Umetsu<br>Mitsuko  | mitsukou@jamstec.go.jp JAMSTEC |  |  |  |
|                         | Hiroshi Miyake  | miyake@kitasato-u.ac.jp        | JAMSTEC                                      |  |  |
|                         | John Smith  | jrsmith@hawaii.edu             | University of Hawaii                         |  |  |
|                         | Jun Nishikawa   | jun_nishikawa@tokai-u.jp       | Tokai University                             |  |  |
|                         | Meagan Putts  | Meagan.putts@noaa.gov          | University of Hawaii                         |  |  |
|                         | Michael<br>Vecchione  | vecchiom@si.edu                | NMFS National Systematics Lab.               |  |  |
|                         | Mike Ford   | michael.ford@noaa.gov          | NOAA NMFS                                    |  |  |
|                         | Mike White  | michael.white@noaa.gov         | OER  |  |  |
|                         | Nolan Barrett   | barrettnh@g.cofc.edu           | FAU Harbor Branch<br>Oceanographic Institute |  |  |
|                         | Tom Hansknecht  | tjhansk@comcast.net            | Barry Vittor and<br>Associates, Inc. retired |  |  |
|                         | Tracey Sutton   | tsutton1@nova.edu              | Nova Southeastern<br>University              |  |  |
| Purpose of the Dive     | The water column is one of the most underexplored environments on the planet. Basic information is lacking on the distributions and abundances of midwater organisms in most parts of the globe, and the vicinity of the Musicians Seamounts remains poorly explored. ROV visual surveys provide crucial data on the distributions, abundances, and behaviors of a variety of midwater animals. ROV surveys are especially well-suited to observe the understudied gelatinous fauna, which commonly fall apart using traditional net sampling methods. Collecting acoustic backscatter data (Simrad EK60) throughout the cruise - including during ROV transects – will complement the ROV surveys by providing critical information on the depth and extent of deep scattering layers, diel vertical migrations, and ROV avoidance behavior. |                                |  |  |  |
| Description of the Dive | Three vertical transects of the water column were made during the dive. The first was a steady oblique descent with optimal lighting conditions met from around 344m depth to 1000m, the second was a series of horizontal transects of 10 minutes duration each at depths of 300, 400, 500, 600, 700 and 800m, and the third descent with horizontal transects of 13 minutes each at 550, 650, 750, 850 and 900m depth.  The most frequently encountered members of the mesopelagic fauna at this site, after perhaps the many Cyclothone fishes and chaetognath   |                                |  |  |  |



arrow worms, were the two-tentacled Narcomedusa Solmundella bitentaculata (600-950m) and doliolid nurse colonies (550-900m). The many-tentacled narcomedusa Solmissus (300-800m) occurred predominantly in the 600-650m layer with a morphotype with nematocyst patches present on the exumbrella being filmed at 650m depth. An undescribed narcomedusa of the genus Bathykorus and with 4 tentacles (600-850m) was observed mostly in the 700-800m layer, while the 8-tentacled Aeginura grimaldii was observed only between 845-900m, suggesting these jelly-eating predators divide up the water column by depth but that most of their prey is distributed in the lower mesopelagic zone where the highest abundances of doliolids occurred as well as many other gelatinous species.

Members of the trachymedusae family Halicreatidae were found throughout the water column (400-990m) with Halicreas minimum at 600, 842, 900 and 990m depths. The animal at 900m had a hyperiid amphipod attached to the rim of its bell and had eaten several of its tentacles. The rhopalonematid trachymedusa genus Arctapodema (525-900m) was quite abundant, particularly between 650-900m depth, with at least two colour morphs observed. Other rhopalonematid trachymedusae that were observed included Colobonema sericeum (600-682m), Pantachogon haeckelli (650-1000m), Crossota rufobrunnea (650-1000m) and what seemed to be an undescribed genus observed at 900m depth.

Scyphomedusae that were observed included Atolla spp. (686-850m), Periphylla periphylla (885m & 988m) and Poralia rufescens (881m).

Very high diversity and biomass of siphonophores was apparent with positive IDs made of Desmophyes annectens (301m), Nanomia bijuga (405m), Lilyopis fluoracantha (550m), Forskalia asymmetrica (672m), Frillagalma vityazi (700m) and Chuniphyes multidentata (625m). Good video was also taken of several other species (eg. Clausophyes sp., Kephyes sp., Lensia sp., a red Prayid, several physonects) where it should be possible to positively identify them to species level once the original quality video becomes available for analysis.

Ctenophores were also abundant and diverse. Several species of the lobate ctenophore Bathocyroe were observed between 550 and 900m depth, while the Thalassocalycid ctenophore Thalassocalyce inconstans was sighted at 300, 400 and 600m depth. A cestid ctenophore was sighted at 300m depth, the genus Lampocteis between 850-970m, a little ruby cydippid morphotype between 650-900m, and many other cydippid and lobate forms throughout the



water column.

Protists were observed quite often with Coelodendrid phaeodarians (840-890m), tuscarorid phaeodarians (750-800m), the "fried egg" collodarian radiolarian [Fig. 2D morphotype from Nakamura et al 2017] at 550m and 676m depth, and several other radiolarians being sighted between 300-850m depth.

Cephalopod highlights included Helicocranchia at 700m depth and Thysanoteuthis at 510m depth. Fish highlights were Alepiosaurus ferox at 900m depth, some very clear imagery of a myctophid fish (?Myctophum) at 500m depth, what was possibly Stylephorus chordatus also filmed at 500m depth, and a huge leptocephalus eel larva also at 500m depth. Several good shots of the resident Cyclothone species were also obtained.

A spiny crustacean larva/postlarva was observed at 550m depth holding a phaeodarian protist in its claws, an ostracod at 650m, a black munnopsid isopod at 654m depth, and several shrimp and krill species that seemed widely distributed throughout the dive.

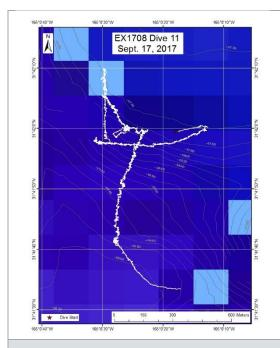
Bioluminescence was recorded during one of the periods with the lights turned off and the camera gain levels cranked up but no effect was noted on the fauna observed immediately after the lights were turned back on in comparison with before they were turned off.


All in all it was a very successful dive and should yield high quality data after the full quality videos are analyzed post-cruise.

Overall Map of the ROV Dive Area


Close-up Map of Main Dive Site







Representative Photos of the Dive





Doliolids, a pelagic tunicate are so transparent, they are extremely difficult to see with the ROV in their solitary stage. When doliolids reproduce asexually, they form these "nurses," with chains of offspring trailing behind. Doliolid nurses were extremely common throughout the water column at this site

The myctophids typically avoid the ROV, but this one stuck around just long enough for us to get a good look at its photophores, the key feature for identifying most myctophids. We have sent the image to John Denton, AMNH, for assistance with identifying it.







There are several undescribed species of *Solmissus* sp. narcomedusae, and taxonomists are working on describing these and their ranges. These were seen mostly from 600-650 m.

This Helicocranchia squid in the family Cranchiidae was seen at 700m.

## Samples Collected

No samples were collected during this dive.

## Please direct inquiries to:

NOAA Office of Ocean Exploration & Research 1315 East-West Highway (SSMC3 10th Floor) Silver Spring, MD 20910 (301) 734-1014

