

NOAA OFFICE OF OCEAN EXPLORATION AND RESEARCH

Final Project Instructions

Date Submitted:	February 21, 2012	
Platform:	NOAA Ship Okeanos Explorer	
Cruise Number:	EX-12-02 Leg I	
Project Title:	Gulf of Mexico Exploration	
Cruise Dates:	February 27- March 14, 2012	

Prepared by: Mashkoor Malik Physical Scientist Office of Ocean Exploration & Research

Approved by:	Dated:		
	Craig W. Russell, NOAA		
	Program Manager		
	Office of Ocean Exploration & Research		
	-		
Approved by:	Dated:		

CAPT David Score, NOAA Commanding Officer Marine Operations Center – Atlantic

I. OVERVIEW

A. Cruise Period

This document contains project instructions for the EX 1202 Leg I of NOAA Ship *Okeanos Explorer* (EX) that focused on exploration of North Eastern region of Gulf of Mexico using the ships' Kongsberg EM302 multibeam sonar, EK 60 and Knudsen sub-bottom profiler. EX1202 Leg I operations are expected to commence on February 27, 2012 at Charleston, SC and conclude on March 14, 2012 at Tampa, FL. The planed transit line from Charleston, SC to the working grounds is ~ 1000 nautical miles and is expected to take ~ 5 days at an average speed of 8.5 knots (Figure 1). Multibeam mapping operations will be conducted 24 hours a day during the transit, including regular XBT casts.

B. Operating Area

The operating area is the North Eastern region in Gulf of Mexico. The proposed transit from Charleston, SC to the working grounds lies entirely within the 200nm exclusive economic zone (EEZ) maritime boundary of the United States of America (Figure 1).

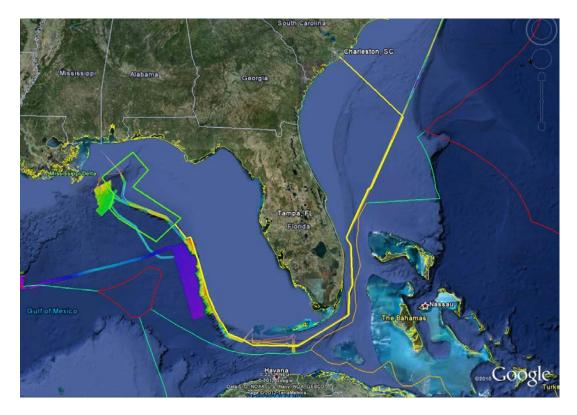


Figure 1: Operating area NE region of Gulf of Mexico (green polygon) with proposed cruise track between Charleston, SC and the working grounds (yellow line). The actual cruise track is subject to change due to weather and survey conditions. Earlier multibeam coverage during

EX1105 (2011) and OER/CCOM survey (2007) is also shown. Green polygons show the EX1202 Leg I exploration areas. National 200nm EEZ boundaries are shown in red. Image created with Google Earth.

Generalized Cruise track for transit between Charleston To Working Grounds				
Longitude	Latitude	Remarks		
-79.85693	32.75026	Charleston, SC		
-77.71536	30.82826			
-79.01868	28.69616			
-79.09227	28.72082			
-79.20350	28.53202			
-79.65795	27.77899			
-79.92335	27.28598			
-79.91110	27.23908	Un-identified Wreck		
-79.78291	27.04459			
-79.78264	25.83920			
-79.90328	25.60884			
-79.94163	24.93895			
-81.66261	24.05567			
-83.15318	24.11725			
-83.49455	24.29183			
-83.95849	24.47801			
-84.15868	24.81545			
-84.19861	24.83653			
-84.43187	25.25626			
-84.42766	25.28962			
-84.60313	25.63112			
-84.91425	26.66798			
-85.03024	26.98718			
-85.17243	27.39212			
-85.32906	27.35784			
-85.71974	27.78521			
-79.85693	32.75026			
-77.71536	30.82826			
-79.01868	28.69616			
-79.09227	28.72082			
-79.20350	28.53202			
-79.65795	27.77899			

	27.28598	-79.92335
	27.23908	-79.91110
	27.04459	-79.78291
	25.83920	-79.78264
	25.60884	-79.90328
	24.93895	-79.94163
	24.05567	-81.66261
	24.11725	-83.15318
	24.29183	-83.49455
	24.47801	-83.95849
	24.81545	-84.15868
	24.83653	-84.19861
	25.25626	-84.43187
	25.28962	-84.42766
	25.63112	-84.60313
	26.66798	-84.91425
	26.98718	-85.03024
	27.39212	-85.17243
	27.35784	-85.32906
Arrive EX1202 Leg 1 Working Grounds	27.78521	-85.71974

Table 1: General waypoints for EX transit from Charleston, SC to the EX1202 Leg I working grounds. The actual cruise track may vary due to prevailing conditions and the discretion of the commanding officer.

The guidance for the choice of mapping areas for this expedition has been synthesized from OER/ Ocean Exploration Advisory Working Group (OEAWG) Atlantic Basin workshop results (held in May 2011) that identified high priority target areas for exploration (Figure 2) and input received from participating scientists from Bureau of Ocean Energy Management (BOEM) and University of New Hampshire (UNH).



Figure 2: Priority exploration targets identified during Atlantic basin workshop held in May 2011. Image created in Google Earth.

Most of the sites in the southern part of the Gulf of Mexico (Figure 2) were excluded from consideration for EX1202 Leg I as they are outside US EEZ and the time frame for this cruise was considered too short to pursue any foreign clearances / permits. Focusing on Northern part of the Gulf, two exploration areas were chosen (Green polygon in Figure 1). The exploration areas cover the two priority areas identified during OEAWG May 2011 workshop: West Florida Escarpment and DeSoto Canyon.

With in Exploration area identified, two mapping priorities areas have been identified (shown as red polygons, Figure 3). The compilation of existing data from National Geophysical Data Center (NGDC) showed that the western Florida escarpment remains largely unexplored. The multibeam coverage obtained in this area during EX1105 and EX1106 during 2011 will be extending by adding lines in the Florida Escarpment priority area.

The DeSoto Canyon has been an exploration priority during last few decades. Previous work in this area has included studies of animal abundance (OER Operation Deep Scope, 2004) by NOAA Office of Ocean Exploration and Research, mapping effort to map canyon heads to study the geomorphology and benthic reef habitats that occur in this area (Gardner et al., 2001) by USGS, and multibeam mapping by BOEM in 1990s of deeper portions of the DeSoto Canyon (Figure 4).

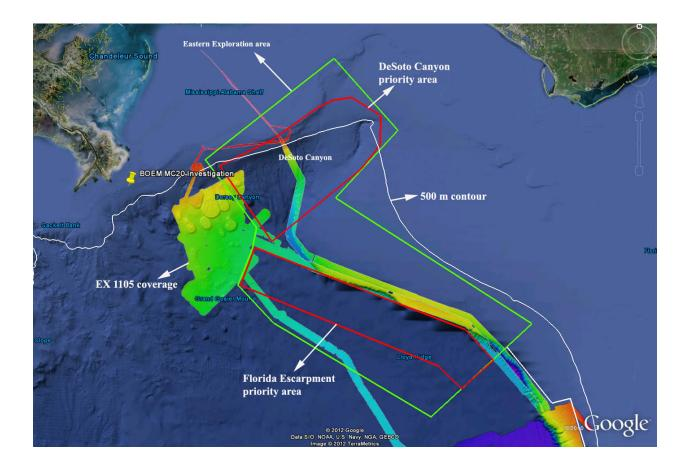


Figure 3: Mapping priority areas being considered for EX1202 leg I. Red polygons: Focus mapping priorities for EX1202 Leg I, Green polygon: Exploration area, white line: 500 m contour line. Image created in Google Earth.

Coordinates of the broad exploration areas (Figure 1) are listed in the following table.

Exploration area coordinates				
Longitude	Latitude	Longitude	Latitude	
-88.3145	29.15689	-85.5064	27.95821	
-87.8598	28.65632	-87.1912	28.88899	
-87.8912	28.5023	-86.6647	29.40115	
-88.0088	28.22295	-87.2225	29.93578	
-87.7007	27.94604	-88.3145	29.15689	
-86.3576	27.25536			

Table 2: Coordinates of EX1202 Leg I exploration area.

A compilation of existing multibeam data in vicinity of DeSoto Canyon identified areas in depths of $\sim 200 - 1000$ m that have not been mapped earlier (see Deep Unmapped and Shallow areas in Figure 4). Based on swath coverage and expected depths, it is estimated that it will take $\sim 8, 4$ and 5 days to map shallow, deep unmapped and deep mapped areas respectively.

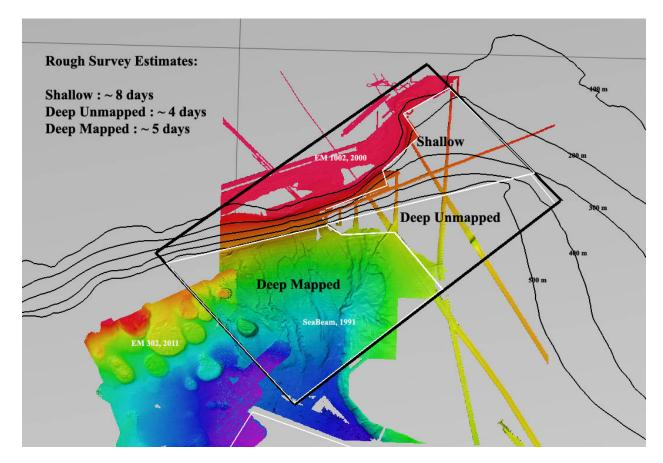


Figure 4: Mapping data compiled in vicinity of DeSoto Canyon. Earlier mapping efforts in this area show EM 302 (2011), Seabeam (1991) and EM 1002 (2000) data collected by NOAA OER, BOEM and USGS respectively. Only EM 302 data collected in 2011 was collected with concurrent water column mapping.

Earlier multibeam work in this area (besides EM 302 2011 work) did not collect water column data. The water column data by multibeam sonar can aid in the detection of gaseous seeps which are important benthic habitat in Gulf of Mexico. The deep area, although already mapped, is being considered for mapping for the purposes of detecting new gaseous seeps. The bathymetric data in this area (labeled as deep mapped, Figure 4) shows reasonable data quality data and therefore repetition of the bathymetric mapping over Seabeam 1991 coverage remains a lower priority.

In addition to DeSoto Canyon mapping a short survey is being considered around location of a

missing platform shown as BOEM MC20 Investigation target in Figure 3. BOEM reported (personal communications with Bill Shedd, BOEM) that after Hurricane Katrina, one of the platforms was reported missing from position 28 56 17 N, 88 58 17 W (MC20) after a land slide occurred in this area. BOEM has requested to investigate the area in vicinity to provide high resolution bathymetry and water column mapping with the aim of identifying the location of the platform on the seafloor. This is expected to take half a day – one day collecting few short lines in vicinity of the reported position.

C. Summary of Objectives

The following are mission objectives for EX1202 Leg I (presented in no particular order):

- 1. Collect deep water multibeam sonar data (MBES)
 - A. Conduct 24-hr mapping operations during transit, *with possible further development of exploration targets and collect bottom and water column data.*
- 2. Conduct training of new SST personnel in all data collection and processing procedures (continuous throughout cruise).
- 3. Collect data from ancillary sonar systems as permitted by staffing / operational paradigm A. EK60 single beam
 - B. Knudsen sub-bottom profiler
 - C. Test updated triggering and syncing for multi-sonar operation
- 4. CTD operations
 - A. One three CTD full ocean casts are anticipated to collect oceanographic data to compare XBT and surface sound speed performance. Collection of additional water samples are being considered pending appropriate staff is available.
- ROV / telepresence system
 A. No ROV / Telepresence operations are anticipated at this time
- 6. XBT operations

A.XBT casts will be collected at regular interval of 4 hours

D. Participating Institutions

National Oceanic and Atmospheric Administration (NOAA) - Office of Ocean Exploration and Research (OER) - 1315 East-West Hwy, Silver Spring, MD 20910 USA

University of New Hampshire (UNH) - Center for Coastal and Ocean Mapping (CCOM) - Jere A. Chase Ocean Engineering Lab, 24 Colovos Road, Durham, NH 03824 USA

Bureau of Ocean Energy Management (BOEM) – 1849 C Street, NW, Washington, DC 20240 USA

E. Personnel (Science Party)

A full mapping complement is necessary for this cruise. Required mission personnel include a mapping lead/expedition coordinator as well as two qualified watchstanders for each of the three eight hour watches. The mapping lead is responsible for facilitating overall mapping operations, including participating in operational meetings, providing guidance for mapping/survey troubleshooting, and communicating status of mapping sensors to personnel on shore.

Name	Affiliation	Position	M/F	Status
Mashkoor Malik	OER (ERT Inc)	Expedition Coord. / Mapping Lead	М	US Citizer
John Doroba	NOAA Ship Rainier	Watch Lead	М	US Citizer
Elaine Stuart	OER (UCAR)	Watch Lead	F	US Citizer
Allison Stone	OER (UCAR)	Watch Stander	F	US Citizer
Anastasia Abramova	UNH/ OER (UCAR)	Watch stander	F	Non-US Citizen
Denise Gordon	OER (NCDDC)	Watch stander	F	US Citizer
Sean Denney	UNH/ OER (UCAR)	Watch stander	М	US Citizer

Table 2: Full list of the science party and their affiliation

F. Administrative

Key Points of Contact:

Ship Operations

Marine Operations Center, Atlantic (MOA) 439 West York Street Norfolk, VA 23510-1145 Telephone: (757) 441-6776 Fax: (757) 441-6495

Chief, Operations Division, Atlantic (MOA) LCDR Jennifer Pralgo Telephone: (757) 441-6716 E-mail: ChiefOps.MOA@noaa.gov Marine Operations Center, Pacific (MOP) 2002 SE Marine Science Drive Newport, OR 97365-5229 Telephone: (541) 867-8700 Fax: (541) 867-8854

Chief, Operations Division, Pacific (MOP) CDR Brian Parks Telephone: (541) 867-8703 Email: ChiefOps.MOP@noaa.gov

Mission Operations

Jeremy Potter, Expedition Manager (on shore) NOAA Office of Ocean Exploration Phone : (301) -734-1025 E-mail : Jeremy.Potter@noaa.gov

Mashkoor Malik, Mapping Lead (Onboard) NOAA Office of Ocean Exploration and Research (ERT, Inc.) Phone: (301) 734-1015/ (603)377-6319E-mail: <u>Mashkoor.Malik@noaa.gov</u>

Other Mission Contacts

Craig Russell, EX Program Manager NOAA Ocean Exploration & Research Phone: 206-526-4803 / 206-518-1068 E-mail: Craig.Russell@noaa.gov

Catalina Martinez, Regional Manager NOAA Office of Ocean Exploration & Research Phone: (401) 874-6250 (o) / (401) 330-9662 (c) Email: <u>Catalina.Martinez@noaa.gov</u>

Shipments

No shipments are necessary for this cruise

G. Diplomatic Clearances

NOT APPLICABLE TO THIS CRUISE

H. Licenses and Permits

See appendix C for categorical exclusion documentation

II. OPERATIONS

A. Cruise Plan Itinerary (All times and dates are subject to prevailing conditions and the discretion of the commanding officer)

CDR Robert Kamphaus, NOAA Commanding Officer NOAA Ship Okeanos Explorer Phone: (401) 378-8284 Email: <u>CO.Explorer@noaa.gov</u>

LT Megan Nadeau, NOAA Operations Officer NOAA Ship *Okeanos Explorer* Phone: (401) 874-6150 (o)/ (207) 240-0957 (c) E-mail: <u>Ops.Explorer@noaa.gov</u>

LCDR Nicola VerPlanck, NOAA Ocean Exploration & Research Phone: 206-526-4801 E-mail: Nicola.Verplanck@noaa.gov

Webb Pinner, Telepresence Lead NOAA Office of Ocean Exploration & Research Phone: (401) 874-6250 (o) / (401) 330-9662 (c) Email: <u>Webb.Pinner@noaa.gov</u>

Date	Operations	Remarks
2/26/12 (Sun)	Mission party arrives on the ship	
2/27/12-3/3/12	Ship transits from Charleston, SC to working grounds	~ 5 days transit Run multibeam swath parallel to previous mapping coverage
3/4/12-3/5/12	Commence and run multibeam mapping lines in vicinity of Western Florida Escarpment	
3/5/12-3/12/12	Run multibeam survey in vicinity of DeSoto Canyon covering previously unmapped areas in depth range between 200 – 1000 m	Priority will be to cover the previously unmapped areas. Additional targets in the already mapped areas may be investigated if signs of gas seepage area detected in water column data.
3/12/12	Investigate missing platform location as identified by BOEM	
3/12/12	Commence transit to Tampa, FL paralleling the mapping completed in vicinity of Western Florida Escarpment area	1-2 days of transit time to Tampa, FL
3/14/12 (Wed)	Arrive Tampa, FL	

Details about salient operations 27 Feb – 14 March, 2012 are summarized as below

B. Telepresence Events

No Telepresence events anticipated during this leg

C. In-Port Events

No port events in Tampa, FL anticipated at this time

D. Staging and Destaging

NOT APPLICABLE TO THIS CRUISE

E. Sonar Operations

Mapping Operations

Round the clock EM 302 and EK 60 data acquisition is being planned for this cruise. Mapping team will ensure that all the standard protocols as laid out in the commanding officer and mapping lead directives will be followed for efficient and safe mapping operations round the clock.

Knudsen sub-bottom profiler has been synchronized with EM 302 but round the clock operations are not anticipated due to excessive noise within the living quarters. As a compromise, it is anticipated that Knudsen sub-bottom profiler will be operated during day times to minimize impact of excessive noise on the crew. The final decision to operate and collect sub-bottom profiler data will be at the discretion of commanding officer.

F. Dive Plan

NOT APPLICABLE TO THIS CRUISE

G. Applicable Restrictions

NOT APPLICABLE TO THIS CRUISE

III. EQUIPMENT

A. Equipment and capabilities provided by the ship

- Kongsberg Simrad EM302 Multibeam Echosounder (MBES)
- Kongsberg Simrad EA600 Deepwater Echosounder
- Knudsen Chirp 3260 Sub-bottom profiler (SBP)
- LHM Sippican XBT (various probes)
- Seabird SBE 911Plus CTD
- Seabird SBE 32 Carousel and 24 2.5 L Niskin Bottles
- CNAV GPS
- POS/MV
- Seabird SBE-45 (Micro TSG)
- Kongsberg Dynamic Positioning-1 System
- NetApps mapping storage system
- CARIS HIPS Software
- IVS Fledermaus Software

- SIS Software
- Hypack Software
- Scientific Computing System (SCS)
- ECDIS
- Met/Wx Sensor Package
- Cruise Information Management System (CIMS)

B. Equipment and capabilities provided by the scientists

• CCOM calibrated hydrophone with pre-amp and data logger (POC: Tom Webber / Andy McCloud).

IV. HAZARDOUS MATERIALS

A. Policy and Compliance

The Expedition Coordinator is responsible for complying with MOCDOC 15, Fleet Environmental Compliance #07, Hazardous Material and Hazardous Waste Management Requirements for Visiting Scientists, released July 2002. Documentation regarding those requirements will be provided by the Chief of Operations, Marine Operations Center, upon request.

By Federal regulations and NOAA Marine and Aviation Operations policy, the ship may not sail without a complete inventory of all hazardous materials by name and the anticipated quantity brought aboard, MSDS and appropriate neutralizing agents, buffers, and/or absorbents in amounts adequate to address spills of a size equal to the amount of chemical brought aboard. The amount of hazardous material arriving and leaving the vessel shall be accounted for by the Expedition Coordinator.

B. Radioactive Isotopes

NOT APPLICABLE TO THIS CRUISE

C. Inventory

NOT APPLICABLE TO THIS CRUISE V. ADDITIONAL PROJECTS

A. Supplementary Projects

NOT APPLICABLE TO THIS CRUISE

B. NOAA Fleet Ancillary Projects

NOT APPLICABLE TO THIS CRUISE

VI. DISPOSITION OF DATA AND REPORTS

A. Data Responsibilities

All data acquired on *Okeanos Explorer* will be provided to the public archives without proprietary rights. All data management activities shall be executed in accordance with NAO 212-15, Management of Environmental and Geospatial Data and Information [http://www.corporateservices.noaa.gov/ames/NAOs/Chap_212/naos_212_15.html].

Ship Responsibilities

The Commanding Officer is responsible for all data collected for missions until those data have been transferred to mission party designees. Data transfers will be documented on NOAA Form 61-29. Reporting and sending copies of project data to NESDIS (ROSCOP form) is the responsibility of OER.

NOAA OER Responsibilities

The Expedition Coordinator will work with the *Okeanos Explorer* Operations Officer to ensure data pipeline protocols are followed for final archive of all data acquired on the EX without proprietary rights.

Deliverables

- a. At sea
 - Daily plans of the Day (POD)
 - Daily situation reports (SITREPS)
 - Daily summary bathymetry data files
- b. Post cruise
 - Refined SOPs for all pertinent operational activities
 - Assessments of all activities
- c. Science
 - Multibeam and XBT raw and processed data (see appendix B for the formal cruise data management plan)
 - Mapping data report
 - 2012 System Readiness Report

Archive

• The Program and ship will work together to ensure documentation and

stewardship of acquired data sets in accordance with NAO 212-15. The Cruise Information Management System is the primary tool used to accomplish this activity.

B. Pre and Post Cruise Meeting

Pre-Cruise Meeting

Prior to departure, the Operation's Officer will conduct a meeting of the scientific party to inform them of cruise objectives and vessel protocols, e.g., meals, watches, etiquette, etc.

Post-Cruise Meeting

Upon completion of the cruise, a meeting will be held by the Operation's Officer and attended by the ship's Survey Technicians, the Expedition Coordinator and members of the scientific party to review the cruise. Concerns regarding safety, efficiency, and suggestions for improvements for future cruises should be discussed.

Shipboard Meetings

Daily Operations Briefing meetings will be held at 1530 in the forward lounge to review the current day, and define operations, associated requirements and staffing needs for the following day. A Plan of the Day (POD) will be posted each evening for the next day in specified locations throughout the ship. A safety brief and overview of POD will occur on the Bridge each morning at 0800. Daily Situation Reports (SITREPS) will be posted as well and shared daily through e-mail and/or the EX PLONE site (<u>http://tethys.gso.uri.edu/OkeanosExplorerPortal</u>).

C. Ship Operation Evaluation Report

Within seven days of the completion of the cruise, a Ship Operation Evaluation form is to be completed by the Expedition Coordinator and lead scientist. The preferred method of transmittal of this form is via email to <u>OMAO.Customer.Satisfation@noaa.gov</u>. If email is not an option, a hard copy may be forwarded to:

Director, NOAA Marine and Aviation Operations NOAA Office of Marine and Aviation Operations 8403 Colesville Road, Suite 500 Silver Spring, MD 20910

VII. MISCELLANEOUS

A. Meals and Berthing

Meals and berthing are required for up to 19 scientists. Meals will be served 3 times daily beginning one hour before scheduled departure, extending throughout the cruise, and ending two hours after the termination of the cruise. Since the watch schedule is split between day and night, the night watch may often miss daytime meals and will require adequate food and beverages (for example a variety of sandwich items, cheeses, fruit, milk, juices) during what are not typically meal hours. Special dietary requirements for scientific participants will be made available to the ship's command at least twenty-one days prior to the survey (e.g., Expedition Coordinator is allergic to fin fish). Berthing requirements, including number and gender of the scientific party, will be provided to the ship by the Expedition Coordinator. The Expedition Coordinator and Operations Officer will work together on a detailed berthing plan to accommodate the gender mix of the scientific party taking into consideration the current make-up of the ship's complement. The Expedition Coordinator is responsible for ensuring the scientific berthing spaces are left in the condition in which they were received; for stripping bedding and linen return; and for the return of any room keys which were issued. The Expedition Coordinator is also responsible for the cleanliness of the laboratory spaces and the storage areas utilized by the scientific party, both during the cruise and at its conclusion prior to departing the ship.

All NOAA scientists will have proper travel orders when assigned to any NOAA ship. The Expedition Coordinator will ensure that all non NOAA or non Federal scientists aboard also have proper orders. It is the responsibility of the Expedition Coordinator to ensure that the entire scientific party has a mechanism in place to provide lodging and food and to be reimbursed for these costs in the event that the ship becomes uninhabitable and/or the galley is closed during any part of the scheduled project.

All persons boarding NOAA vessels give implied consent to comply with all safety and security policies and regulations which are administered by the Commanding Officer. All spaces and equipment on the vessel are subject to inspection or search at any time. All personnel must comply with OMAO's Drug and Alcohol Policy dated May 7, 1999 which forbids the possession and/or use of illegal drugs and alcohol aboard NOAA Vessels.

B. Medical Forms and Emergency Contacts

The NOAA Health Services Questionnaire (NHSQ, Revised: 08/08) must be completed in advance by each participating scientist. The NHSQ can be obtained from the Expedition Coordinator or the NOAA website at <u>NOAA HEALTH SERVICES QUESTIONNAIRE</u> found at http://www.omao.noaa.gov/medical/NHSQ_Final_wi_Instructions_fill.pdf. The completed form should be sent to the Regional Director of Health Services at Marine Operations Center. The participant can mail, fax, or scan the form into an email using the contact information below. The NHSQ should reach the Health Services Office no later than 4 weeks prior to the cruise to allow time for the participant to obtain and submit additional information that health services might require before clearance to sail can be granted. Please contact MOC Health Services with any questions regarding eligibility or completion of the NHSQ. Be sure to include proof of tuberculosis (TB) testing, sign and date the form, and indicate the ship or ships the participant

will be sailing on. Clearances are valid for 2 years for personnel under age 50 and 1 year for age 50 and over. All PPD's expire after one year from the date of administration. The participant will receive an email notice when medically cleared to sail if a legible email address is provided on the NHSQ.

Contact information:

Regional Director of Health Services Marine Operations Center – Atlantic 439 W. York Street Norfolk, VA 23510 Telephone 757.441.6320 Fax 757.441.3760 E-mail: MOA.Health.Services@noaa.gov

Please make sure the <u>medical.explorer@noaa.gov</u> email address is cc'd on all medical correspondence.

Prior to departure, the Expedition Coordinator must provide a listing of emergency contacts to the Operations Officer for all members of the scientific party, with the following information: name, address, relationship to member, and telephone number.

Emergency contact form is included as Appendix A.

C. Shipboard Safety

Wearing open-toed footwear or shoes that do not completely enclose the foot (such as sandals or clogs) outside of private berthing areas is not permitted. Steel-toed shoes are required to participate in any work dealing with suspended loads, including CTD deployments and recovery. The ship does not provide steel-toed boots. Hard hats are also required when working with suspended loads. Work vests are required when working near open railings and during small boat launch and recovery operations. Hard hats and work vests will be provided by the ship when required.

Operational Risk Management: For every operation to be conducted aboard the ship (NOAAwide initiative), risk management procedures will be followed. For each operation, risks will be identified and assessed for probability and severity. Risk mitigation strategies / measures will be investigated and implemented where possible. After mitigation, the residual risk will have to be assessed to make Go-No Go decisions for the operations. Particularly with new operations, risk assessment will be ongoing and updated as necessary. This does not only apply to over-the-side operations, but to everyday tasks aboard the vessel that pose risk to personnel and property.

- CTD, ROV (and other pertinent) ORM documents will be followed by all personnel working on board the EX.
- All personnel on board are in the position of calling a halt to operations/activities in the event of a safety concern.

D. Communications

A daily situation report (SITREP) on operations prepared by the Expedition Coordinator will be relayed to the program office. Sometimes it is necessary for the Expedition Coordinator to communicate with another vessel, aircraft, or shore facility. Through various modes of communication, the ship is able to maintain contact with the Marine Operations Center on an as needed basis. These methods will be made available to the Expedition Coordinator upon request, in order to conduct official business. The ship's primary means of communication with the Marine Operations Center is via e-mail and the Very Small Aperture Terminal (VSAT) link. Standard VSAT bandwidth at 128kbs is shared by all vessels staff and the science team at no charge. Increased bandwidth in 30 day increments is available on the VSAT systems at increased cost to the scientific party. If increased bandwidth is being considered, program accounting is required it must be arranged at least 30 days in advance.

Specific information on how to contact the NOAA Ship *Okeanos Explorer* and all other fleet vessels can be found at: <u>http://www.moc.noaa.gov/phone.htm</u>

Important Telephone and Facsimile Numbers and E-mail Addresses

Ocean Exploration and Research (OER):

OER Program Administration: Phone: (301) 734-1010 Fax: (301) 713-4252 E-mail: Firstname.Lastname@noaa.gov

University of New Hampshire, Center for Coastal and Ocean Mapping

Phone:(603) 862-3438Fax:(603) 862-0839

NOAA Ship Okeanos Explorer - Telephone methods listed in order of increasing expense:

EX Cellular: (401) 378-7947 EX Iridium: (808) 659-9179 OER Mission Iridium (dry lab): (808) 851-3827

EX INMARSAT B Line 1: 011-872-764-852-328 Line 2: 011-872-764-852-329 Voice Over IP (VoIP) Phone: 301-713-7772 (expect a delay once picked up by directory)

E-Mail: <u>Ops.Explorer@noaa.gov</u> - (mention the person's name in SUBJECT field)

<u>expeditioncoordinator.explorer@noaa.gov</u> - For dissemination of all hands emails by Expedition Coordinator while on board. See ET for password.

E. IT Security

Any computer that will be hooked into the ship's network must comply with the NMAO Fleet IT Security Policy prior to establishing a direct connection to the NOAA WAN. Requirements include, but are not limited to:

- 1. Installation of the latest virus definition (.DAT) file on all systems and performance of a virus scan on each system.
- 2. Installation of the latest critical operating system security patches.
- 3. No external public Internet Service Provider (ISP) connections.

Completion of these requirements prior to boarding the ship is required.

Non-NOAA personnel using the ship's computers or connecting their own computers to the ship's network must complete NOAA's IT Security Awareness Course within 3 days of embarking.

F. Foreign National Guests Access to OMAO Facilities and Platforms

Request for Foreign national Guest access to NOAA Ship Okeanos Explorer for Anastasia Abramova (The Russian Federation citizen) has been approved. All appropriate requirements have been completed as of 21 February.

All foreign national access to the vessel shall be in accordance with <u>NAO 207-12</u> and <u>RADM De</u> <u>Bow's March 16, 2006 memo</u>.

The following are basic requirements. Full compliance with <u>NAO 207-12</u> is required.

Responsibilities of the Expedition Coordinator:

1. Provide the Commanding Officer with the e-mail generated by the FRNS granting approval for the foreign national guest's visit. This e-mail will identify the guest's DSN and will serve as evidence that the requirements of <u>NAO 207-12</u> have been complied with.

- Escorts The Expedition Coordinator is responsible to provide escorts to comply with <u>NAO 207-12</u> Section 5.10, or as required by the vessel's DOC/OSY Regional Security Officer. Ensure all non-foreign national members of the scientific party receive the briefing on Espionage Indicators (<u>NAO 207-12</u>) at least annually or as required by the servicing Regional Security Officer.
- 3. Export Control The NEFSC currently neither possesses nor utilizes technologies that are subject to Export Administration Regulations (EAR).

The Commanding Officer and the Expedition Coordinator will work together to implement any access controls necessary to ensure no unlicensed export occurs of any controlled technology onboard regardless of ownership.

Responsibilities of the Commanding Officer:

- 1. Ensure only those foreign nationals with DOC/OSY clearance are granted access.
- 2. Deny access to OMAO platforms and facilities by foreign nationals from countries controlled for anti-terrorism (AT) reasons and individuals from Cuba or Iran without written NMAO approval and compliance with export and sanction regulations.
- 3. Ensure foreign national access is permitted only if unlicensed deemed export is not likely to occur.
- 4. Ensure receipt from the Expedition Coordinator or the DSN of the FRNS e-mail granting approval for the foreign national guest's visit.
- 5. Ensure Foreign Port Officials, e.g., Pilots, immigration officials, receive escorted access in accordance with maritime custom to facilitate the vessel's visit to foreign ports.
- 6. Export Control 8 weeks in advance of the cruise, provide the Expedition Coordinator with a current inventory of OMAO controlled technology onboard the vessel and a copy of the vessel Technology Access Control Plan (TACP). Also notify the Expedition Coordinator of any OMAO-sponsored foreign nationals that will be onboard while program equipment is aboard so that the Expedition Coordinator can take steps to prevent unlicensed export of Program controlled technology. The Commanding Officer and the Expedition Coordinator will work together to implement any access controls necessary to ensure no unlicensed export occurs of any controlled technology onboard regardless of ownership.
- Ensure all OMAO personnel onboard receive the briefing on Espionage Indicators (<u>NAO</u> <u>207-12</u>) at least annually or as required by the servicing Regional Security Officer.

Responsibilities of the Foreign National Sponsor:

- 1. Export Control The foreign national's sponsor is responsible for obtaining any required export licenses and complying with any conditions of those licenses prior to the foreign national being provided access to the controlled technology onboard regardless of the technology's ownership.
- 2. The DSN of the foreign national shall assign an on-board Program individual, who will be responsible for the foreign national while on board. The identified individual must be

a U.S. citizen, NOAA (or DOC) employee. According to DOC/OSY, this requirement cannot be altered.

3. Ensure completion and submission of the Certification of Conditions and Responsibilities for a Foreign National Guest as required by <u>NAO 207-12</u> Section 5.03.h.

Appendix A

EMERGENCY DATA SHEET NOAA OKEANOS EXPLORER

PRINT CLEARLY		
NAME:		
(Last, First, N	(fiddle)	
Mailing Address		
	(Other than the ship address)	
Phone (Home)		
(Cell)		
Emergency Contact:		
	(Name and Relationship)	
Address:		
Phone (Home)		
(Work)		
(Cell)		
Email:		
Signature	Date	

Appendix B: EX 1201 Data Management Plan

All data collected during this expedition is expected to be archived at the National Geophysical Data Center (NGDC) in accordance with the NOAA / OER data management protocols. Detailed data management plans are being developed currently and will be provided to the ship by end of the expedition.



UNITED STATES DEPARTMENT OF COMMERCE National Oceanic and Atmospheric Administration OCEANIC AND ATMOSPHERIC RESEARCH Office of Ocean Exploration and Research Silver Spring, MD 20810

MEMORANDUM FOR: The Record

 FROM:
 John McDonough

 Deputy Director NOAA Office of Ocean Exploration

 and Research (OER)

 SUBJECT:
 Categorical Exclusion for NOAA Ship Okeanos Explorer cruise

 EX1202 Leg I

NAO 216-6, Environmental Review Procedures, requires all proposed projects to be reviewed with respect to environmental consequences on the human environment. This memorandum addresses the NOAA Ship Okeanos Explorer's scientific sensors possible affect on the human environment.

Description of Project

This project is part of the NOAA Office of Ocean Exploration and Research's "Science Program" and entails multi-disciplinary ocean mapping and exploration activities designed to increase knowledge of the marine environment. This project is entitled "EX1202 Leg I Gulf of Mexico exploration" and will be lead by Mashkoor Malik, a physical scientist for the *Okeanos Explorer* program within OER. The ship will depart Charleston, SC on February 27, 2012, and arrive in Tampa, Florida on March 14, 2012, and conduct sonar mapping operations at all times during the transit. Focused mapping and sonar testing operations will occur at offshore areas in North Eastern Gulf of Mexico. Acoustic instruments that will be operational during the project are a 30 kHz multibeam echosounder (Kongsburg EM 302), an 18 kHz singlebeam echosounder (Kongsberg EK 60), and a 3.5 kHz sub-bottom profiler (Knudsen Chirp 3260). Additionally, expendable bathythermographs (XBTs) will be deployed regular intervals in association with multibeam data collection.

Effect of Projects

As expected for ocean research with limited duration or presence in the marine environment, this project will not have the potential for significant impacts. Knowledgeable experts who are aware of the sensitivities of the marine environment will conduct the at-sea portions of this project.

Categorical Exclusion

This project would not result in any changes to the human environment. As defined in Sections 5.05 and 6.03.c.3 (a) of NAO 216-6, this is a research project of limited size or magnitude or with only short-term effects on the environment and for which any cumulative effects are negligible. As such, this project is categorically excluded from the need to prepare an environmental assessment.

Signed: John McDonough, Deputy Director Date: 2/16/12



Printed on Recycled Paper